# **Open Geospatial Consortium**

Submission Date: 2019-11-19

Approval Date: 2021-01-26

Publication Date: 2023-06-21

External identifier of this OGC® document: <a href="http://www.opengis.net/doc/is/timeseriesml/1.3">http://www.opengis.net/doc/is/timeseriesml/1.3</a>

Internal reference number of this OGC® document: 15-042r6

Version: 1.3.0

Category: OGC® Implementation Standard

Editor: James Tomkins, Dominic Lowe, Paul Hershberg

# OGC TimeseriesML 1.3 – XML Encoding of the Timeseries Profile of Observations and Measurements

## Copyright notice

Copyright © 2021 Open Geospatial Consortium To obtain additional rights of use, visit <a href="http://www.opengeospatial.org/legal/">http://www.opengeospatial.org/legal/</a>.

## Warning

This document is an OGC Member approved international standard. This document is available on a royalty free, non-discriminatory basis. Recipients of this document are invited to submit, with their comments, notification of any relevant patent rights of which they are aware and to provide supporting documentation.

Document type: OGC® Standard
Document subtype: Implementation
Document stage: Approved
Document language: English

#### License Agreement

Permission is hereby granted by the Open Geospatial Consortium, ("Licensor"), free of charge and subject to the terms set forth below, to any person obtaining a copy of this Intellectual Property and any associated documentation, to deal in the Intellectual Property without restriction (except as set forth below), including without limitation the rights to implement, use, copy, modify, merge, publish, distribute, and/or sublicense copies of the Intellectual Property, and to permit persons to whom the Intellectual Property is furnished to do so, provided that all copyright notices on the intellectual property are retained intact and that each person to whom the Intellectual Property is furnished agrees to the terms of this Agreement.

If you modify the Intellectual Property, all copies of the modified Intellectual Property must include, in addition to the above copyright notice, a notice that the Intellectual Property includes modifications that have not been approved or adopted by LICENSOR.

THIS LICENSE IS A COPYRIGHT LICENSE ONLY, AND DOES NOT CONVEY ANY RIGHTS UNDER ANY PATENTS THAT MAY BE IN FORCE ANYWHERE IN THE WORLD.

THE INTELLECTUAL PROPERTY IS PROVIDED "AS IS", WITHOUT WARRANTY OF ANY KIND, EXPRESS OR IMPLIED, INCLUDING BUT NOT LIMITED TO THE WARRANTIES OF MERCHANTABILITY, FITNESS FOR A PARTICULAR PURPOSE, AND NONINFRINGEMENT OF THIRD PARTY RIGHTS. THE COPYRIGHT HOLDER OR HOLDERS INCLUDED IN THIS NOTICE DO NOT WARRANT THAT THE FUNCTIONS CONTAINED IN THE INTELLECTUAL PROPERTY WILL MEET YOUR REQUIREMENTS OR THAT THE OPERATION OF THE INTELLECTUAL PROPERTY WILL BE UNINTERRUPTED OR ERROR FREE. ANY USE OF THE INTELLECTUAL PROPERTY SHALL BE MADE ENTIRELY AT THE USER'S OWN RISK. IN NO EVENT SHALL THE COPYRIGHT HOLDER OR ANY CONTRIBUTOR OF INTELLECTUAL PROPERTY RIGHTS TO THE INTELLECTUAL PROPERTY BE LIABLE FOR ANY CLAIM, OR ANY DIRECT, SPECIAL, INDIRECT OR CONSEQUENTIAL DAMAGES, OR ANY DAMAGES WHATSOEVER RESULTING FROM ANY ALLEGED INFRINGEMENT OR ANY LOSS OF USE, DATA OR PROFITS, WHETHER IN AN ACTION OF CONTRACT, NEGLIGENCE OR UNDER ANY OTHER LEGAL THEORY, ARISING OUT OF OR IN CONNECTION WITH THE IMPLEMENTATION, USE, COMMERCIALIZATION OR PERFORMANCE OF THIS INTELLECTUAL PROPERTY.

This license is effective until terminated. You may terminate it at any time by destroying the Intellectual Property together with all copies in any form. The license will also terminate if you fail to comply with any term or condition of this Agreement. Except as provided in the following sentence, no such termination of this license shall require the termination of any third party end-user sublicense to the Intellectual Property which is in force as of the date of notice of such termination. In addition, should the Intellectual Property, or the operation of the Intellectual Property, infringe, or in LICENSOR's sole opinion be likely to infringe, any patent, copyright, trademark or other right of a third party, you agree that LICENSOR, in its sole discretion, may terminate this license without any compensation or liability to you, your licensees or any other party. You agree upon termination of any kind to destroy or cause to be destroyed the Intellectual Property together with all copies in any form, whether held by you or by any third party.

Except as contained in this notice, the name of LICENSOR or of any other holder of a copyright in all or part of the Intellectual Property shall not be used in advertising or otherwise to promote the sale, use or other dealings in this Intellectual Property without prior written authorization of LICENSOR or such copyright holder. LICENSOR is and shall at all times be the sole entity that may authorize you or any third party to use certification marks, trademarks or other special designations to indicate compliance with any LICENSOR standards or specifications. This Agreement is governed by the laws of the Commonwealth of Massachusetts. The application to this Agreement of the United Nations Convention on Contracts for the International Sale of Goods is hereby expressly excluded. In the event any provision of this Agreement shall be deemed unenforceable, void or invalid, such provision shall be modified so as to make it valid and enforceable, and as so modified the entire Agreement shall remain in full force and effect. No decision, action or inaction by LICENSOR shall be construed to be a waiver of any rights or remedies available to it.

# **Contents**

1.	Sco	Scope				
2.	Cor	ıform	ance	8		
3.	Ref	erenc	es	9		
4.	Ter	ms ar	nd Definitions	10		
5.	Cor	vent	ions	12		
	5.1	Abł	previated Terms	12		
	5.2	UM	L Notation	12		
	5.3	Fine	ding Requirements and Recommendations	13		
6.	XM	L Im	plementation (normative)	13		
	6.1	XM	L encoding principles	13		
	6.1.	1	Conformance to GML 3.3 encoding rules for codelists	13		
	6.1.	2	Extends the OGC Implementation Schema for Coverages	13		
	6.1.	3	Virtual typing	14		
	6.1.	4	Efficiency of encoding	15		
	6.1.	5	Abstract requirements and conformances classes	16		
	6.2	XM	L Examples	16		
	6.3	Req	uirements Class: XML Rules	17		
	6.3.	1	Requirements class overview	18		
	6.4	Req	uirements Class: Timeseries Observation	18		
	6.4.	1	Requirements class overview	19		
	6.5	Req	uirements Class: Timeseries (TVP) Observation	19		
	6.5.	1	Requirements class overview	19		
	6.6	Req	uirements Class: Categorical Timeseries (TVP) Observation	19		
	6.6.	1	Requirements class overview	20		

6.7	Red	quirements Class: Measurement Timeseries (TVP) Observation	20
6.	7.1	Requirements class overview	20
6.8	Reg	quirements Class: Timeseries (Domain Range) Observation	20
6.	8.1	Requirements class overview	20
6.9	Red	quirements Class: Categorical Timeseries (Domain Range) Observation.	21
6.	9.1	Requirements class overview	21
6.10	Reg	quirements Class: Measurement Timeseries (Domain Range) Observation	n 21
6.	10.1	Requirements class overview	21
6.11	Red	quirements Class: Timeseries encoded as Time-Value Pairs	21
6.	11.1	Requirements class overview	23
6.	11.2	CategoricalTVP properties	24
6.	11.3	Measure properties	24
6.	11.4	MeasurementTVP properties	24
6.	11.5	TimeseriesTVP properties	25
6.	11.6	TimeValuePair properties	25
6.12	Red	quirements Class: Categorical (TVP) Timeseries	25
6.	12.1	Requirements class overview	26
6.13	Red	quirements Class: Measurement (TVP) Timeseries	26
6.	13.1	Requirements class overview	26
6.14	Red	quirements Class: Timeseries encoded as Domain Range	26
6.	14.1	Requirements class overview	27
6.	14.2	TimeseriesMetadataExtension properties	28
6.	14.3	AnnotationCoverage properties	28
6.	14.4	TimeseriesDomainRange properties	29
6.15	Red	quirements Class: Collection	30

	6.15	.1	Requirements class overview	30
6.1	6	Req	uirements Class: MonitoringFeature	33
	6.16	.1	Requirements class overview	33
6.1	.7	Req	uirements Class: MonitoringFeature as Feature of Interest	35
	6.17	.1	Requirements class overview	35
6.1	.8	Req	uirements Class: ObservationProcess	36
	6.18	.1	Requirements class overview	36
6.1	9	Req	uirements Class: Timeseries Metadata	37
	6.19	.1	Requirements class overview	38
	6.19	.2	CommentBlock properties	41
	6.19	.3	PointMetadata properties	41
	6.19	.4	TimeseriesMetadata properties	42
A.	1	Con	formance class: XML Rules	45
<b>A</b>	2	Con	formance class: Timeseries Observation	47
Α.	3	Con	formance class: Timeseries (TVP) Observation	48
Α.	4	Con	formance class: Categorical Timeseries (TVP) Observation	48
Α.:	5	Con	formance class: Measurement Timeseries (TVP) Observation	49
Α.	6	Con	formance class: Timeseries (Domain Range) Observation	49
A.	7	Con	formance class: Categorical Timeseries (Domain Range) Observation	50
Α.	8	Con	formance class: Measurement Timeseries (Domain Range) Observation.	50
A.:	9	Con	formance class: Timeseries encoded as Time-Value Pairs	51
A.	10	Con	formance class: Categorical (TVP) Timeseries	53
A.	11	Con	formance class: Measurement (TVP) Timeseries	54
A.	12	Con	formance class: Timeseries encoded as Domain Range	54
A.	13	Con	formance class: Collection	56

A.14	Conformance class: MonitoringFeature	. 57
A.15	Conformance class: MonitoringFeature as Feature of Interest	. 57
A.16	Conformance class: ObservationProcess	. 58
A.17	Conformance class: Timeseries Metadata	. 58
B.1	DataQualityCode Codelist	. 60
B.2	InterpolationCode Codelist	. 60
B.3	ProcessTypeCode Codelist	. 62
B.4	ProcessingCode Codelist	. 62
B.5	SampledMediumCode Codelist	. 62
B.6	StatusCode Codelist	62

#### i. Abstract

TimeseriesML 1.3 defines an XML encoding that implements the OGC Timeseries Profile of Observations and Measurements, with the intent of allowing the exchange of such data sets across information systems. Through the use of existing OGC standards, it aims at being an interoperable exchange format that may be re-used to address a range of data exchange requirements.

## ii. Keywords

The following are keywords to be used by search engines and document catalogues.

Timeseries, Observations, Exchange, Interoperability, OGC, TimeseriesML, XML, GML

#### iii. Preface

This standard is an XML implementation of the conceptual model defined in OGC Timeseries Profile of Observations and Measurements. This standard has been developed from work initially undertaken within OGC WaterML 2.0: Part 1 – Timeseries.

Attention is drawn to the possibility that some of the elements of this document may be the subject of patent rights. The Open Geospatial Consortium shall not be held responsible for identifying any or all such patent rights.

Recipients of this document are requested to submit, with their comments, notification of any relevant patent claims or other intellectual property rights of which they may be aware that might be infringed by any implementation of the standard set forth in this document, and to provide supporting documentation.

## iv. Security Considerations

No security considerations have been made for this Standard

# v. Submitting organizations

The following organizations submitted this Document to the Open Geospatial Consortium (OGC):

- Australian Bureau of Meteorology
- Met Office
- Australian Commonwealth Scientific and Industrial Research Organisation (CSIRO)
- Landcare Research
- Météo-France
- KISTERS AG
- Environment Canada
- US National Weather Service

#### vi. Submitters

All questions regarding this submission should be directed to the editor or the submitters:

Name	Affiliation
James Tomkins	UK Met Office
Dominic Lowe	Australian Bureau of Meteorology
Bruce Bannerman	Australian Bureau of Meteorology
Tony Boston	Australian Bureau of Meteorology
Simon Cox	CSIRO
Peter Taylor	CSIRO
James Doyle	Environment Canada
Jack Lindsey	Environment Canada
Michael Natschke	Kisters
Michael Utech	Kisters
Alistair Ritchie	Landcare Research
Frédéric Guillaud	Météo-France
Paul Hershberg	US National Weather Service

## 1. Scope

This document is an OGC® Implementation Standard for the representation of the Timeseries Profile of Observations and Measurements as XML. TimeseriesML 1.3 is implemented as an application schema of the Geography Markup Language version 3.3, making use of the OGC Observations & Measurements standards. TimeseriesML 1.3 is designed as an extensible schema to allow encoding of data to be used in a variety of exchange scenarios. Example areas of usage are: cross-border exchange of observational data; release of data for public dissemination; enhancing disaster management through data exchange; and exchange in support of national reporting. The core aspect of the Timeseries Profile of Observations and Measurements is the correct, precise description of timeseries. This document defines an implementation of this profile.

#### 2. Conformance

This standard defines an XML encoding standard for the OGC Timeseries Profile of Observations and Measurements.

Conformance with this standard shall be checked using all the relevant tests specified in Annex A (normative) of this document. The framework, concepts, and methodology for testing, and the criteria to be achieved to claim conformance are specified in the OGC Compliance Testing Policies and Procedures and the OGC Compliance Testing web site<sup>1</sup>.

In order to conform to this OGC<sup>TM</sup> interface standard, a software implementation shall choose to implement:

1. Any one of the conformance classes specified in Annex A (normative).

All requirements-classes and conformance-classes described in this document are owned by the standard(s) identified.

#### 3. References

The following normative documents contain provisions that, through reference in this text, constitute provisions of this document. For dated references, subsequent amendments to, or revisions of, any of these publications do not apply. For undated references, the latest edition of the normative document referred to applies.

OGC: OGC 15-043 – Timeseries Profile of Observations and Measurements, 2016

OGC: OGC 08-131r3 – The Specification Model – A Standard for Modular Specification, 2009

ISO: ISO 19103:2005 – Conceptual Schema Language, 2005

ISO: ISO 19108:2002 – Geographic information – Temporal schema, 2002

ISO: ISO 19109:2005 – Geographic information – Rules for application schema, 2005

ISO: ISO 8601- Data elements and interchange formats – Information interchange – Representation of dates and times, 2019

OGC: OGC Abstract Specification Topic 20 – Observations and Measurements (OGC Document 10-004r3, aka ISO 19156:2011), 2011

OGC: OGC Abstract Specification Topic 2 – Spatial Referencing by Coordinates (aka ISO 19111:2007), 2007

OGC: OGC Abstract Specification Topic 6 – Schema for Coverage geometry and functions (OGC Document 07-011, aka ISO 19123:2005), 2005

OGC: OGC Abstract Specification Topic 11 – Geographic information — Metadata (aka ISO 19115:2003), 2003

OGC: OGC 07-036 Geography Markup Language (aka ISO 19136:2007), 2007

OGC: OGC WaterML2.0 part 1 – timeseries. OGC 10-126r4, 2014

OGC: OGC Observations and Measurements v2.0 OGC Document 10-004r1 (also published as ISO/DIS 19156:2010, Geographic information— Observations and Measurements), 2010

OGC: OGC SWE Common Data Model Encoding Standard v2.0 OGC Document 08-094r1, 2011

UCUM: Unified Code for Units of Measure (UCUM) – Version 1.8, 2009

Unified Modeling Language (UML). Version 2.3, 2010

Extensible Markup Language (XML) – Version 1.0 (Fourth Edition), 2006

XML Schema – Version 1.0 (Second Edition), 2004

#### 4. Terms and Definitions

This document used the terms defined in Policy Directive 49<sup>1</sup>, which is based on the ISO/IEC Directives, Part 2, Rules for the structure and drafting of International Standards. In particular, the word "shall" (not "must") is the verb form used to indicate a requirement to be strictly followed to conform to this Standard and OGC documents do not use the equivalent phrases in the ISO/IEC Directives, Part 2.

For the purposes of this document, the following additional terms and definitions apply.

#### 4.1

#### Coverage

Feature that acts as a function to return values from its range for any direct position within its spatial, temporal or spatiotemporal domain

[ISO 19123:2005, definition 4.17]

#### 4.2

#### **Domain Feature**

Feature of a type defined within a particular application domain

[ISO 19156, definition 4.4]

#### 4.3

#### **Feature**

Abstraction of real-world phenomena

<sup>&</sup>lt;sup>1</sup> https://portal.ogc.org/public ogc/directives/directives.php

[ISO 19101:2002, definition 4.11]

#### 4.4

#### **Observation**

Act of observing a property

[ISO 19156, definition 4.10]

#### 4.5

#### **Observation Procedure**

Method, algorithm or instrument, or system of these which may be used in making an observation

[ISO19156, definition 4.11]

#### 4.6

## **Property < General Feature Model>**

Facet or attribute of an object referenced by a name

EXAMPLE: Abby's car has the colour red where "colour red" is a property of the car instance

## 4.7

## Sampling Feature

Feature, such as a station, transect, section or specimen, which is involved in making observations concerning a domain feature

[ISO19156, definition 4.16]

#### 4.8

#### Sensor

Type of observation procedure that provides the estimated value of an observed property at its output

Note: A sensor uses a combination of physical, chemical or biological means in order to estimate the underlying observed property. At the end of the measuring chain electronic devices often produce signals to be processed

[OGC SWE Common 2.0, definition 4.5.]

#### 4.9

#### Timeseries

A sequence of data values which are ordered in time. The sequence typically records (or predicts) the value of a property of a feature over a time interval, with interim values at times within the interval. These times are monotonic and are often, but not always, at regular intervals (e.g., an hourly timeseries).

#### 5. Conventions

#### 5.1 Abbreviated Terms

In this document the following abbreviations and acronyms are used or introduced:

ISO International Organization for Standardization

O&M Observations and Measurements

OGC Open Geospatial Consortium

SensorML Sensor Model Language

SWE Sensor Web Enablement

TSML TimeseriesML

TVP Time-Value Pair

UML Unified Modeling Language

UTC Coordinated Universal Time

XML Extensible Markup Language

#### 5.2 UML Notation

The diagrams that appear in this standard are presented using the Unified Modeling Language (UML) static structure diagram.

**Note:** Within the context of this profile, the following color scheme is used to identify the package in which the class exists. This is just for informative purposes.

Blue: Defined within the Timeseries Profile of O&M (conceptual model)

Yellow: Defined within this standard (XML implementation model)



Green: ISO19156 – Observations & Measurements



Red: Other (ISO or GML)

## 5.3 Finding Requirements and Recommendations

This standard is identified as <a href="http://www.opengis.net/spec/timeseriesml/1.3.">http://www.opengis.net/spec/timeseriesml/1.3.</a> For clarity, each normative statement in this standard is in one and only one place and defined within a requirements class table and identified with a URI, whose root is the specification URI. In this standard, all requirements are associated to tests in the abstract test suite in Annex A using the URL of the requirement as the reference identifier.

Requirements classes are separated into their own clauses and named and specified according to inheritance (direct dependencies). The Conformance test classes in the test suite are similarly named to establish an explicit and mnemonic link between requirements classes and conformance test classes.

## 6. XML Implementation (normative)

In addition to the UML conceptual model this standard defines a GML XML Schema implementation that is compliant to the UML conceptual model. The XML Schemas for this implementation are published at:

## http://schemas.opengis.net/tsml/1.3/

Schematron patterns are implemented for some requirements where appropriate and are published at the same location.

## 6.1 XML encoding principles

The following principles apply to data encoded according to the TimeseriesML 1.3 XML schema.

#### 6.1.1 Conformance to GML 3.3 encoding rules for codelists

This XML Schema implementation imports the OGC GML 3.2.1 schemas. However codelists are implemented according to the clarified rules for codelists in the OGC GML 3.3 specification. Namely that items in codelists are referred to using gml:ReferenceType and not encoded with gml:CodeType.

None of the GML 3.3 schema types are used in this implementation and therefore only GML 3.2.1 schemas are imported by the TimeseriesML 1.3 XML schemas. This is consistent with the note in the GML 3.3 specification which reads: *A GML application schema conforming to this standard will import the GML 3.2 schema plus zero or more additional GML 3.3 schemas as needed.* 

#### 6.1.2 Extends the OGC Implementation Schema for Coverages

The TimeseriesML schema supports both an interleaved time-value pair encoding and a domain, range encoding. The domain, range encoding inherits from the coverage schema defined in the OGC Implementation Schema for Coverages (09-146r2). The interleaved timeseries encoding is a representation of a special case of the CV\_DiscreteCoverage class from OGC Abstract Specification Topic 6, in which each GeometryValuePair has a

'geometry' which is a timestamp, and a 'value' which is a measure or other simple datatype. The OGC CIS v1.1 specification provides alternative representations of coverages, including an option for interleaving coverages, which can be useful for timeseries of more complex values.

## 6.1.3 Virtual typing

In accordance with OMXML, the specialization of the OM\_Observation result type is provided through schematron restriction. The om:type element may be used to specify the type of OM\_Observation that is being encoded. This shall be done using the OGC Name URI for the corresponding type from the following table.

Table 1 - O&M URIs for observation specializations

TimeseriesML 1.3	OGC Name	Content of om:result in TimeseriesML 1.2 XML <sup>1</sup>
MeasurementTimeseriesTVPObservation	http://www.opengis.n et/def/observationTyp e/timeseriesML/1.3/ MeasurementTimeser iesTVPObservation	type='tsml:Timeseries' result.value='tsml:Mea surementTVP'
CategoricalTimeseriesTVPObservation	http://www.opengis.n et/def/observationTyp e/timeseriesML/1.3/C ategoricalTimeseries TVPObservation	type='tsml:Timeseries' result.value ='tsml:CategoricalTVP'
MeasurementTimeseriesDomainRangeObservation	http://www.opengis.n et/def/observationTyp e/timeseriesML/1.3/ MeasurementTimeser iesDomainRangeObs ervation	type='tsml:Timeseries DomainRange'
CategoricalTimeseriesDomainRangeObservation	http://www.opengis.n et/def/observationTyp e/timeseriesML/1.3/C ategoricalTimeseries DomainRangeObserv ation	type='tsml:Timeseries DomainRange'

Likewise, a *tsml:type* property is present on the TimeseriesDomainRange type to enable a soft-typing approach to this class. The values for this property should be taken from Table 2.

Table 2 - TimeseriesML URIs for TimeseriesDomainRange specialisations

Timeseries Profile of O&M Type	tsml:type value in tsml:TimeseriesDomainRange
MeasurementTimeseriesDomainRangeTim eseries	http://www.opengis.net/def/timeseriesType/timeseriesML/1.3/Tim e/MeasurementTimeseriesDomainRange
CategoricalTimeseriesDomainRangeTimes eries	http://www.opengis.net/def/timeseriesType/timeseriesML/1.3/Tim e/CategoricalTimeseriesDomainRange

## **6.1.4** Efficiency of encoding

This XML Schema implementation takes the approach that, where conceptual classes can be combined without loss of clarity, they are. For example, the same metadata classes are used for both Categorical and Measurement timeseries. This is to avoid a proliferation of similar classes in the XML encoding.

The following table outlines the mapping between the conceptual model and the XML Schema implementation.

Table 3 - Mapping of Timeseries Profile of Observations and Measurments to Timeseries ML 1.3 XML Schema types

Timeseries Profile of Observations and Measurements	TimeseriesML 1.3 XML
Collection	tsml:Collection
DocumentMetadata	tsml:DocumentMetadata
CategoricalTimeseriesTVPObservation	om:OM_Observation*
MeasurementTimeseriesTVPObservation	
CategoricalTimeseriesDomainRangeObservation	
MeasurementTimeseriesDomainRangeObservation	
TimeseriesTVP	tsml:TimeseriesTVP
MeasurementTimeseriesTVP	
CategoricalTimeseriesTVP	
TimeseriesDomainRange	tsml:TimeseriesDomainRange
MeasurementTimeseriesDomainRange	
CategoricalTimeseriesDomainRange	
PointMetadata	tsml:PointMetadata
MeasurementPointMetadata	

CategoricalPointMetadata	
TimeValuePair	tsml:TimeValuePair (abstract)
MeasureTimeValuePair	tsml:MeasurementTVP
CategoricalTimeValuePair	tsml:CategoricalTVP
ObservationProcess	tsml:ObservationProcess
MonitoringFeature	tsml:MonitoringFeature
* The specialization of OM_Observation is provided type.	through Schematron rather than a specialized XML

type.

## 6.1.5 Abstract requirements and conformances classes

As noted in the OGC Modular Specification section 6.2, the tests for abstract conformance classes may need to be described in the subclass classes if the base requirements classes are ambiguous for the abstract class. This is the case for the two styles of timeseries conformance classes, domain-range and interleaved (time-value pair). Some requirements for these classes are re-specified in more concrete terms to allow more explicit testing.

## **6.2 XML Examples**

XML examples are published alongside the XML schemas at http://schemas.opengis.net/tsml/1.3/. In all examples, the following namespaces are used:

**Table 4 - XML Example Code Namespaces** 

Identifier	Namespace URL
xsi	http://www.w3.org/2001/XMLSchema-instance
Gml	http://www.opengis.net/gml/3.2
Om	http://www.opengis.net/om/2.0
xlink	http://www.w3.org/1999/xlink
tsml	http://www.opengis.net/timeseriesml/1.0
gmd	http://www.isotc211.org/2005/gmd
gco	http://www.isotc211.org/2005/gco
sam	http://www.opengis.net/sampling/2.0
sams	http://www.opengis.net/samplingSpatial/2.0

# 6.3 Requirements Class: XML Rules

Requirements C	lass		
http://www.opengis	http://www.opengis.net/spec/timeseriesml/1.3/req/xsd-xml-rules		
Name	XML Rules		
Dependency	http://www.w3.org/TR/xmlschema-2		
Dependency	http://standards.iso.org/iso/8601/2004/4		
Dependency	http://www.opengis.net/doc/IS/GML/3.2#clause-2.4		
Dependency	http://www.opengis.net/spec/GML/3.3/req/definitions		
Dependency	http://www.opengis.net/spec/SWE/2.0/req/xsd-simple-components		
	/req/xsd-xml-rules/iso8601-time		
Requirement	All date-time elements shall be encoded using ISO8601 extended time format.		
	/req/xsd-xml-rules/time-zone		
	The value of each time element (defined in the TimeValuePairType 'time' element) shall include a time zone definition using a signed 4-digit character or a 'Z' to represent Zulu or Greenwich Mean Time (GMT). This is defined by the following regular expression:		
Requirement	(Z [+-]HH:MM)		
	/req/xsd-xml-rules/unit-of-measure		
All units of measure shall use the appropriate code from the The Unified Code for U Measure (UCUM) code system. The unit of measure shall be identified by encoding UCUM code <sup>1</sup> in the 'code' attribute of the tsml:uom element.			
	<sup>1</sup> The UCUM base codes are available in XML form here:		
Requirement	http://unitsofmeasure.org/ucum-essence.xml.		
	/req/xsd-xml-rules/swe-types		
	When using the SWE Common types, the following elements shall not be used:		
	swe:quality (AbstractSimpleComponentType), swe:nilValues		
	(AbstractSimpleComponentType), swe:constraint (QuantityType, QuantityRangeType,		
Requirement	CategoryType). The attributes 'optional' and 'updatable' from the base type 'AbstractDataComponent' shall also not be used.		

	/rec/xsd-xml-rules/xlink-title	
<b>Requirement</b> If an xlink:href is used to reference a controlled vocabulary item, the element should enter the xlink:title attribute with a text description of the referenced item.		
	/rec/xsd-xml-rules/vocabulary-references	
	When specifying references to vocabulary (code) items using an xlink:href, a resolvable HTTP URL should be used which, when resolved, should provide suitable description of the concept being referenced.	
Requirement		
	/rec/xsd-xml-rules/xlink-valid-local-reference	
	If an xlink:href is a local reference then the referenced element must exist.	
Requirement		

# **6.3.1** Requirements class overview

This requirements class contains a set of general rules applicable to the XML encoding.

## 6.4 Requirements Class: Timeseries Observation

Requirements Class  http://www.opengis.net/spec/timeseriesml/1.3/req/xsd-timeseries-observation	
Dependency	http://www.opengis.net/spec/OMXML/2.0/req/observation
Dependency	http://www.opengis.net/spec/timeseries/1.3/req/uml-timeseries-observation
Dependency	http://www.opengis.net/spec/timeseries/1.3/req/uml-domain-range-timeseries-observation
Dependency	http://www.opengis.net/spec/timeseries/1.3/req/uml-categorical-domain-range-timeseries-observation
Dependency	http://www.opengis.net/spec/timeseries/1.3/req/uml-measurement-domain-range-timeseries-observation
Dependency	http://www.opengis.net/spec/timeseries/1.3/req/uml-timeseries-tvp-observation
Dependency	http://www.opengis.net/spec/timeseries/1.3/req/uml-categorical-timeseries-tvp-observation
Dependency	http://www.opengis.net/spec/timeseries/1.3/req/uml-measurement-timeseries-tvp-observation

Dependency	http://www.opengis.net/spec/timeseriesml/1.3/req/xsd-xml-rules
Requirement	/req/xsd-timeseries-observation/procedure  The xml element om:procedure shall contain an element which is a subtype of OM_Process, such as tsml:ObservationProcess element, or a subtype of SWE AbstractProcess or a reference to an external definition of the process using the xlink:href attribute.
Requirement	/req/xsd-timeseries-observation/phenomenonTime  The om:phenomenonTime element shall contain a gml:TimePeriod element that represents the temporal extent of the timeseries result of the observation.

## 6.4.1 Requirements class overview

This requirements class restricts the content model for the XML element OM\_Observation relating specifically to timeseries observations. The requirements classes that depend on this class describe specific result types of time series. The restrictions rules for OM\_Observation are captured in the 'xsd-timeseries-observation.sch' Schematron file.

## 6.5 Requirements Class: Timeseries (TVP) Observation

Requirements Class	
http://www.opengis.net/spec/timeseriesml/1.3/req/xsd-timeseries-tvp-observation	
Name	Timeseries (TVP) Observation
	/req/xsd-timeseries-tvp-observation/result
Requirement	The xml element om:result shall contain a concrete subelement in the substitution group tsml:TimeseriesTVP.

## 6.5.1 Requirements class overview

This requirements class captures the core type of timeseries observation – one with a result of an interleaved time-value pair timeseries. This restriction is defined in the 'xsd-timeseries-tvp-observation.sch' Schematron file.

## 6.6 Requirements Class: Categorical Timeseries (TVP) Observation

Requirements Class	
http://www.opengis.net/spec/timeseriesml/1.3/req/xsd-categorical-timeseries-tvp-observation	
Name	Categorical Timeseries (TVP) Observation

	/req/xsd-categorical-timeseries-tvp-observation/result
Requirement	The xml element om:result shall have a value that matches the content model defined by tsml:CategoricalTVP.

#### 6.6.1 Requirements class overview

This requirements class restricts the type of timeseries observation to one with a result of an interleaved time-value pair timeseries where each value is a Category. This restriction is defined in the 'xsd-categorical-timeseries-tvp-observation.sch' Schematron file.

## 6.7 Requirements Class: Measurement Timeseries (TVP) Observation

Requirements Class	
http://www.opengis.net/spec/timeseriesml/1.3/req/xsd-measurement-timeseries-tvp-observation	
Name	Measurement Timeseries (TVP) Observation
	/req/xsd-measurement-timeseries-tvp-observation/result  The xml element om:result shall have a value that matches the content model defined by
Requirement	tsml:MeasurementTVP.

## **6.7.1** Requirements class overview

This requirements class restricts the type of timeseries observation to one with a result of an interleaved time-value pair timeseries where each value is a Measure. This restriction is defined in the 'xsd-measurement-timeseries-tvp-observation.sch' Schematron file.

## 6.8 Requirements Class: Timeseries (Domain Range) Observation

Requirements Class	
http://www.opengis.net/spec/timeseriesml/1.3/req/xsd-timeseries-domain-range-observation	
Name	Timeseries (Domain Range) Observation
Dogwinson and	/req/xsd-timeseries-domain-range-observation/result  The xml element om:result shall contain a concrete subelement in the substitution group
Requirement	tsml:TimeseriesDomainRange.

#### 6.8.1 Requirements class overview

This requirements class captures the domain range type of timeseries observation. This restriction is defined in the 'xsd-timeseries-domain-range-observation.sch' Schematron file.

## 6.9 Requirements Class: Categorical Timeseries (Domain Range) Observation

Requirements Class	
http://www.opengis.net/spec/timeseriesml/1.3/req/xsd-categorical-timeseries-domain-range-observation	
Name	Categorical Timeseries (Domain Range) Observation
Requirement	/req/xsd-categorical-timeseries-domain-range-observation/result  The xml element om:result shall contain a concrete subelement in the substitution group tsml:TimeseriesDomainRange with range element values of type Category contained in a (GML) ValueArray

## 6.9.1 Requirements class overview

This requirements class captures the categorical domain range type of timeseries observation.

## 6.10 Requirements Class: Measurement Timeseries (Domain Range) Observation

Requirements Class	
http://www.opengis.net/spec/timeseriesml/1.3/req/xsd-measurement-timeseries-domain-range-observation	
Name	Measurement Timeseries (Domain Range) Observation
	/req/xsd-measurement-timeseries-domain-range-observation/result
Requirement	The xml element om:result shall contain a concrete subelement in the substitution group tsml:TimeseriesDomainRange with a rangeset of type QuantityList.

# 6.10.1 Requirements class overview

This requirements class captures the measurement domain range type of timeseries observation.

## 6.11 Requirements Class: Timeseries encoded as Time-Value Pairs

Requirements Class	
http://www.opengis.net/spec/timeseriesml/1.3/req/xsd-timeseries-tvp	
Name	Timeseries encoded as Time-Value Pairs
Target Type	XML encoding
Dependency	http://www.opengis.net/spec/timeseries/1.3/req/uml-timeseries-core
Dependency	http://www.opengis.net/spec/timeseries/1.3/req/uml-timeseries-tvp

Dependency	http://www.opengis.net/spec/timeseries/1.3/req/uml-categorical-timeseries-tvp
Dependency	http://www.opengis.net/spec/timeseries/1.3/req/uml-measurement-timeseries-tvp
Dependency	http://www.opengis.net/spec/timeseriesml/1.3/req/xsd-xml-rules
	/req/xsd-timeseries-tvp/valid
Requirement	The content model of this XML element shall have a value that matches the content model defined by tsml:TimeseriesTVP.
	/req/xsd-timeseries-tvp/time-increasing
Requirement	The domain elements (implemented as the tsml:point element) shall be ordered in increasing time.
	/req/xsd-timeseries-tvp/record-homogenous
Requirement	The type of the tsml:value element (range) shall be the same for each point in the timeseries, with the exception null values which may be used on any value.
Requirement	/req/xsd-timeseries-tvp/domain-time
	The domain of the timeseries coverage shall consist only of a temporal component.  /req/xsd-timeseries-tvp/default-point-metadata
Requirement	If the element defaultPointMetadata is present, the specified metadata elements apply as default values to all subsequent point elements encoded in the timeseries. If a metadata element is specified for a point then it overrides the default value. For elements with multiple cardinality (e.g., qualifiers), defaults shall be overridden if a single element is defined in the metadata.
	/req/xsd-timeseries-tvp/equidistant-encoding
	If the <i>baseTime</i> and <i>spacing</i> elements are defined, the <i>time</i> element shall not be encoded. The time instants shall be calculated according to the following:
	time (n) = baseTime + (n * spacing)
	n = zero-based point index.
	e.g., baseTime= 2011-01-01T00:00:00, spacing=P15M points:
	[0] - 2011-01-01T00:00:00
	[1] - 2011-01-01T00:15:00
	[2] - 2011-01-01T00:30:00
Dogwing t	[3] - 2011-01-01T00:45:00
Requirement	[4] - 2011-01-01T01:00:00

	/req/xsd-timeseries-tvp/time-mandatory
Requirement	If the baseTime and spacing elements are not present, the time element shall be encoded.
	/req/xsd-timeseries-tvp/null-value
Requirement	To indicate a value is null, the xsi:nil attribute shall be set to 'true'.
	/req/xsd-timeseries-tvp/null-point-reason
Requirement	If a point is specified as null, a nilReason or censoredReason shall be provided.
	/rec/xsd-timeseries-tvp/nil-reason-vocab
	When specifying a null point reason (nilReason), one of the following URLs should be used:
	Inapplicable (http://www.opengis.net/def/nil/OGC/0/inapplicable)
	Missing (http://www.opengis.net/def/nil/OGC/0/missing)
	Template (http://www.opengis.net/def/nil/OGC/0/template) - value will be available at later date.
	Unknown (http://www.opengis.net/def/nil/OGC/0/unknown)
Requirement	Withheld (http://www.opengis.net/def/nil/OGC/0/withheld.html)

# 6.11.1 Requirements class overview

The Time-Value Pair (TVP) Encoding schema contains types suitable for encoding TimeSeries (both Measurement and Categorical) in a sequence of time-value pairs.

Note that this time-value pair encoding of timeseries encoding takes the name 'Timeseries TVP'.

The domain range encoding equivalent takes the name TimeseriesDomainRange.

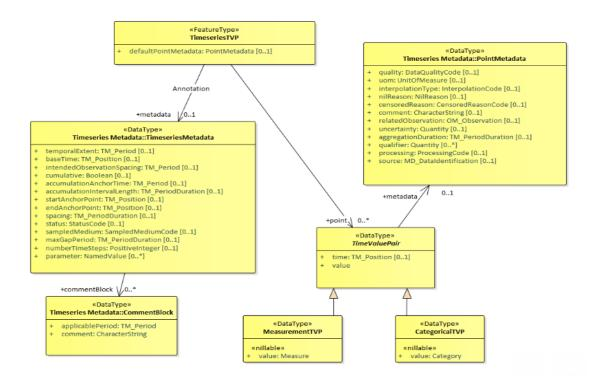


Figure 1 - TVPEncoding

The complete TVP encoding of timeseries, including associated metadata classes is shown in the figure above.

## **6.11.2** CategoricalTVP properties

CategoricalTVP is the encoding for time, value pairs where the value is a category.

Property	Definition	Data types and values	Multiplicity
value	The categorical value of the data point (e.g., 'High')	Category	11

#### **6.11.3** Measure properties

Measure is a measure implementation with an optional unit of measure (so that the unit of measure can be set to a default for the whole timeseries rather than repeating the unit for each data value).

Property	Definition	Data types and values	Multiplicity
uom	Unit of measure	Uom	01

## **6.11.4** MeasurementTVP properties

MeasurementTVP is the encoding for time, value pairs where the value is a measure.

Property	Definition	Data types and values	Multiplicity
Value	The measurement value for this data point (e.g., 5.3m)	Measure	11

# **6.11.5** TimeseriesTVP properties

The core class for the timeseries time-value pair encoding.

Property	Definition	Data types and values	Multiplicity
point	Data points (time-value pairs) for the timeseries.	TimeValuePair	0*
metadata	Metadata about the timeseries	TimeseriesMetadata	01
defaultPointMetadata	Default metadata for each point in the timeseries (can be over-ridden on a perpoint basis).	PointMetadata	01

# **6.11.6** TimeValuePair properties

A base class for different time-value pair implementations.

Property	Definition	Data types and values	Multiplicity
metadata	Point metadata for this point (over-rides any default point metadata for the timeseries).	PointMetadata	01
time	Time component of the time-value pair. (A point on the timeseries).	TM_Position	01
value	Value component of the time-value pair (a value result such as a measurement).		11

# 6.12 Requirements Class: Categorical (TVP) Timeseries

Requirements Class		
http://www.opengis.net/spec/timeseriesml/1.3/req/xsd-categorical-timeseries-tvp		
Name	Name Categorical (TVP) Timeseries	
Requirement	/req/xsd-categorical-timeseries-tvp/value-category  The type of the tsml:value XML element shall be a swe:Category.	

## **6.12.1** Requirements class overview

This requirements class restricts the value type of each time-value pair to be a Category.

## 6.13 Requirements Class: Measurement (TVP) Timeseries

Requirements Class		
http://www.opengis.net/spec/timeseriesml/1.3/req/xsd-measurement-timeseries-tvp		
Name	Measurement (TVP) Timeseries	
Requirement	/req/xsd-measurement-timeseries-tvp/value-measure  The type of the tsml:value element shall be a tsml:Measure.	

## 6.13.1 Requirements class overview

This requirements class restricts the value type of each time-value pair to be a Measure.

# 6.14 Requirements Class: Timeseries encoded as Domain Range

Requirements (	Class
http://www.openg	is.net/spec/timeseriesml/1.3/req/xsd-timeseries-dr
Name	Timeseries encoded as Domain Range
Target Type	XML encoding
Dependency	http://www.opengis.net/doc/GML/GMLCOV/1.0.1#clause-6
Dependency	http://www.opengis.net/spec/timeseriesml/1.3/req/xsd-xml-rules
Dependency	http://www.opengis.net/spec/timeseries/1.3/req/uml-timeseries-core
Dependency	http://www.opengis.net/spec/timeseries/1.3/req/uml-timeseries-domain-range
Dependency	http://www.opengis.net/spec/timeseries/1.3/req/uml-measurement-timeseries-domain-range
Dependency	http://www.opengis.net/spec/timeseries/1.3/req/uml-categorical-timeseries-domain-range
	/req/xsd-timeseries-dr/valid
Requirement	The content model of this XML element shall have a value that matches the content model defined by tsml:TimeseriesDomainRange.

	/req/xsd-timeseries-dr/time-increasing		
Requirement	The domain elements shall be ordered in increasing time.		
	/req/xsd-timeseries-dr/record-homogenous		
Requirement	The type of each range element shall be the same for each point in the timeseries, with the exception null values which may be used on any value.		
	/req/xsd-timeseries-dr/domain-time		
Requirement	The domain of the timeseries coverage shall consist only of a temporal component.		
	/req/xsd-timeseries-dr/default-point-metadata		
Requirement	If the element defaultPointMetadata is present, the specified metadata elements apply as default values to all subsequent point elements encoded in the timeseries. If a metadata element is specified for a point then it overrides the default value. For elements with multiple cardinality (e.g., qualifiers), defaults shall be overridden if a single element is defined in the metadata.		

## 6.14.1 Requirements class overview

The Domain Range Encoding schema contains types suitable for encoding TimeSeries (both Measurement and Categorical) in a domain (times), range (values) block. This schema extends the OGC GMLCov schema.

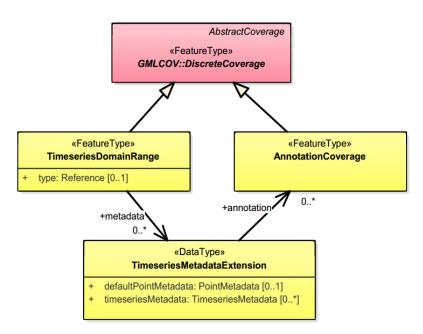


Figure 2 - XML Schema Encoding of Timeseries Domain Range

The TimeseriesDomainRange encoding extends the OGC Implementation Model for Coverages by adding bespoke metadata and annotation elements.

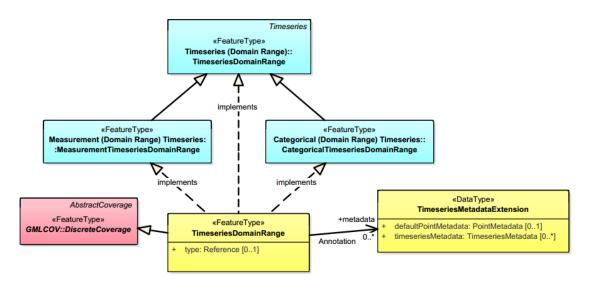


Figure 3 - TimeSeries (Domain Range) Schema

The class TimeseriesDomainRange is used for all domain range encodings. It extends the GMLCov DiscreteCoverage with a timeseries metadata extension.

#### 6.14.2 TimeseriesMetadataExtension properties

TimeseriesMetadataExtension enables use of TimeseriesML metadata classes in GMLCov XML schema. The associated XML examples demonstrate how this is applied in practice.

Definition	Data types and values	Multiplicity
An annotation coverage corresponding to points on the timeseries.	AnnotationCoverage	0*
Default metadata for each point in the timeseries.	PointMetadata	01
Metadata applicable to the whole timeseries or individual regularly spaced segments of an irregularly spaced whole timeseries.	TimeseriesMetadata	0*
	An annotation coverage corresponding to points on the timeseries.  Default metadata for each point in the timeseries.  Metadata applicable to the whole timeseries or individual regularly spaced segments of an irregularly spaced whole	An annotation coverage corresponding to points on the timeseries.  Default metadata for each point in the timeseries.  Metadata applicable to the whole timeseries or individual regularly spaced segments of an irregularly spaced whole

#### **6.14.3** AnnotationCoverage properties

An annotation coverage can be used to apply metadata to individual points in the timeseries.

Informative note: In the XML Schema the AnnotationCoverage is a specialisation of the gmlcov:AbstractDiscreteGoverage XML Schema type. This standard is not otherwise prescriptive about the content of the AnnotationCoverage beyond that specified in the

OGC Coverages Implementation Model but it could be used to provide a value array or list of comments or other values as in the two examples below.

```
<tsml:AnnotationCoverage gml:id="quality cov">
    <qml:domainSet</pre>
    xlink:href="#temporal domain"/>
    <gml:rangeSet>
         <gml:CategoryList</pre>
         codeSpace="http://opengis.net/def/waterml/2.0/quali
    ty/">good bad good missing good bad</gml:CategoryList>
    </gml:rangeSet>
    <qmlcov:rangeType/>
</tsml:AnnotationCoverage>
<tsml:AnnotationCoverage gml:id="comment cov">
    <qml:domainSet</pre>
    xlink:href="#temporal domain"/>
    <qml:rangeSet>
         <qml:ValueArray qml:id="comment array">
             <qml:valueComponents>
                  <gml:Category>This is a free text
                  comment</qml:Category> <qml:Category</pre>
                  xsi:nil="true"/> <gml:Category>Example
                  comment</gml:Category> <gml:Category>Another
                  one</gml:Category> <gml:Category>Has to be one for
                  each point</gml:Category>
             </gml:valueComponents>
         </gml:ValueArray>
    </gml:rangeSet>
    <qmlcov:rangeType/>
</tsml:AnnotationCoverage>
```

## 6.14.4 TimeseriesDomainRange properties

The TimeseriesDomainRange element extends the OGC coverage model with metadata extensions for timeseries data. The metadata classes are the same as for the time-value pair encoding.

Property	Definition	Data types and values	Multiplicity
metadata	Metadata extension to accommodate TimeseriesML 1.3 metadata classes.	TimeseriesMetadataExtension	0*

	If present, the sub-element 'type' shall indicate		
	the class of timeseries. A register of type		
	identifiers corresponding with the timeseries		
	types in TimeseriesML 1.3, is provided by OGC		
	at		
	http://www.opengis.net/def/timeseriesType/time		
type	seriesML/1.3	Reference	01

# 6.15 Requirements Class: Collection

Requirements Class		
http://www.opengis	s.net/spec/timeseriesml/1.3/req/xsd-collection	
Name	Collection	
Target Type	XML encoding	
Dependency	http://www.opengis.net/spec/timeseries/1.3/req/uml-collection	
Dependency	http://www.opengis.net/spec/timeseries/1.3/req/uml-sampling-feature-collections	
Dependency	http://www.opengis.net/spec/timeseriesml/1.3/req/xsd-xml-rules	
	/req/xsd-collection/valid	
Requirement	The content model of this element shall have a value that matches the content model defined by tsml:Collection.	
	/req/xsd-collection/sampling-feature-single	
Requirement	Single sampling features shall be described using SF_SpatialSamplingFeature or a derivative thereof.	
	/req/xsd-collection/sampling-feature-group	
Requirement	Groups of sampling points shall be described using SF_SamplingFeatureCollection feature type from ISO19156.	

# **6.15.1** Requirements class overview

The Collection schema contains a collection element as well as other document specific types.

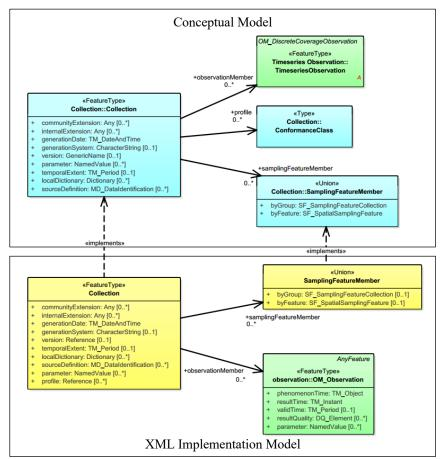


Figure 4 - XML Implementation of Collection and associated classes

The XML Schema implementation of Collection maps closely to the conceptual model. The key implementation points to note are that all observationMembers are implemented by OM\_Observation, and that ConformanceClass is implemented as a reference (xlink:href) from DocumentMetadata.

#### **6.15.1.1** Collection properties

TimeseriesML defines a generic collection feature type, Collection, to allow the grouping of observations and/or sampling features with metadata to describe the nature of the collection. Such collections are required in a number of data exchange scenarios; whether the underlying transport technology is web services, FTP or other technologies.

Property	Definition	Data types and values	Multiplicity
observationMember	One or more timeseries observations	OM_Observation	0*
samplingFeatureMember	A sampling feature or group of sampling features.	SamplingFeatureMember	0*
communityExtension	Use this extension point for community-agreed extensions to the schema.	Any	0*

internalExtension	Use this extension point for internal extensions that have not been defined for external use.	Any	0*
generationDate	The date this data was generated.	TM_DateAndTime	11
generationSystem	The system from which this data was generated.	CharacterString	01
Version	This version property is distinct from the version of the TimeseriesML schema. It is a version of the whole standards package: schema, vocabularies, used profiles etc. I.e., a version to allow specific versions associated with usage of a schema version with other components.	Reference	01
temporalExtent	Describes the temporal extent of the all the timeseries contained within the collection (if they exist).	TM_Period	01
localDictionary	A dictionary containing definitions of terms.	Dictionary	0*
sourceDefinition	Provides a context for identification of particular data elements through use of MD_DataIdentification. These can be referenced from individual timeseries values.	MD_DataIdentification	0*
Parameter	A soft-typed parameter for extra metadata properties.	NamedValue	0*
Profile	Profile may be used to reference a definition of a conformance class that this document conforms to.	Reference	0*

# **6.15.1.2** SamplingFeatureMember properties

A sampling feature member may be either a single sampling feature (e.g., MonitoringFeature) or a group of features (SF\_SamplingFeatureCollection). This is a Union class.

Property	Definition	Data types and values	Multiplicity
byGroup	A group of sampling features.	SF_SamplingFeatureCollection	01
byFeature	A sampling feature.	SF_SpatialSamplingFeature	01

#### 6.16 Requirements Class: MonitoringFeature

1 0		
Requirements Class		
http://www.opengis	s.net/spec/timeseriesml/1.3/req/xsd-monitoring-feature	
	1	
Name	MonitoringFeature	
Target Type		
	XML encoding	
Dependency		
	http://www.opengis.net/spec/timeseries/1.3/req/uml-monitoring-feature	
Dependency		
	http://www.opengis.net/spec/timeseriesml/1.3/req/xsd-xml-rules	
	/req/xsd-monitoring-feature/valid	
Daguinamant	The content model of this element shall have a value that matches the content model	
Requirement	defined by tsml:MonitoringFeature.	

## 6.16.1 Requirements class overview

The Monitoring Feature schema contains the definition of the Monitoring Feature type that is the (sampling) feature of interest of a TimeSeries observation.

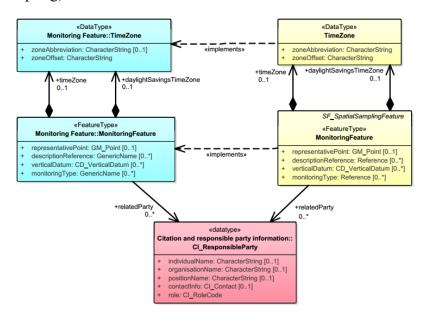


Figure 5 - MonitoringFeature Schema

## **6.16.1.1** MonitoringFeature properties

A MonitoringFeature is a spatial sampling feature (O&M) where observations are recorded. This monitoring feature often corresponds to a fixed instrument or monitoring site but it can also be an anonymous spatial location. The monitoring feature is a proxy for a real-world feature.

Property	Definition	<b>Data types and values</b>	Multiplicity
daylightSavingsTimeZone	The timezone that the MonitoringFeature is located in when daylight savings applies.	TimeZone	01
timeZone	The timezone that the MonitoringFeature is located in.	TimeZone	01
relatedParty	The details of a party related to this MonitoringFeature. Multiple related parties may be described using the role code list (from ISO 19115). The most common relationships are likely to be: owner, originator, pointOfContact, principalInvestigator and distributor.	CI_ResponsibleParty	0*
representativePoint	A point location that is representative of the monitoring feature's location. Typically this is used when the shape of the monitoring feature is an area or other non-point geometry. It may also be used to provide an approximate point location in sensitive observation scenarios.	GM_Point	01
descriptionReference	Provide extra descriptive information about a monitoring feature. This could be a link to an HTML page describing the location, photos of a monitoring point, history records etc.	Reference	0*
	Specifies the elevation that is used as the zero point, or datum, for height-related measurements. The datum is defined using a vertical datum, which may be defined using the ISO19111 type CD_VerticalDatum, or an agreed upon datum may be reference by its identifier. E.g., the Australian Height Datum (AHD), Tasmania = "EPSG::5112".		
verticalDatum	The CD_VerticalDatum type allows specification of the local vertical datum as a height above another reference datum. E.g., local vertical datum is 23m above the AHD.	CD_VerticalDatum	0*

	A thematic characterisation of the type of monitoring feature. E.g.,		
monitoringType	meteorological, surface water, groundwater, water quality etc.	Reference	0*

## 6.16.1.2 TimeZone properties

Representation of a timezone.

Property	Definition	Data types and values	Multiplicity
zoneAbbreviation	Abbreviation for a timezone e.g., AEST.	CharacterString	01
zoneOffset	Time zone offset e.g., +10:00 GMT	CharacterString	11

## 6.17 Requirements Class: MonitoringFeature as Feature of Interest

Requirements Class		
nttp://www.opengis.	.net/spec/timeseriesml/1.3/req/xsd-monitoring-feature-feature-of-interest	
Name	MonitoringFeature as Feature of Interest	
Dependency	http://www.opengis.net/spec/OMXML/2.0/req/observation	
Dependency	http://www.opengis.net/spec/timeseries/1.3/req/uml-timeseries-observation	
Dependency	http://www.opengis.net/spec/timeseries/1.3/req/uml-monitoring-feature-foi	
Dependency	http://www.opengis.net/spec/timeseriesml/1.3/req/xsd-xml-rules	
Requirement	/req/xsd-monitoring-feature-of-interest/featureOfInterest  The featureOfInterest element of TimeseriesObservation shall have a value that matches the content model defined by tsml:MonitoringFeature.	

## **6.17.1** Requirements class overview

This requirements class captures the restriction of OM\_Observation where the feature of interest is a monitoring feature. This class is to be used for most in-situ style monitoring situations where the TimeseriesML 1.3 monitoring feature is sufficient for representing the location metadata.

## 6.18 Requirements Class: ObservationProcess

Requirements Class			
http://www.opengis.	http://www.opengis.net/spec/timeseriesml/1.3/req/xsd-observation-process		
Name	ObservationProcess		
Target Type	XML encoding		
Dependency	http://www.opengis.net/spec/timeseries/1.3/req/uml-observation-process		
Dependency	http://www.opengis.net/spec/timeseriesrml/1.3/req/xsd-xml-rules		
	/req/xsd-observation-process/valid		
Requirement	The content model of this element shall have a value that matches the content model defined by tsml:ObservationProcess.		

## 6.18.1 Requirements class overview

The ObservationProcess schema defines a basic process type that may be used to describe the procedure used in a TimeSeries Observation event.

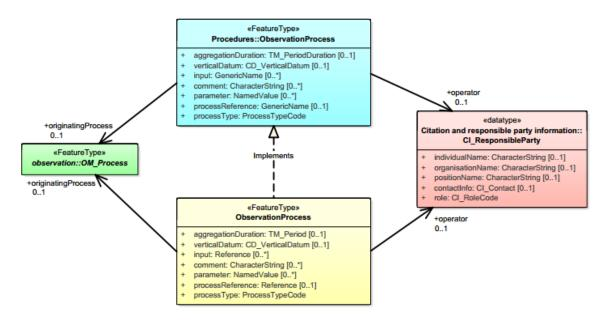


Figure 6 - ObservationProcess Schema

#### **6.18.1.1** ObservationProcess properties

Information about the process used in the Observation.

Property Definition	Data types and values	Multiplicity
---------------------	-----------------------	--------------

	Describes the party responsible for performing the process. E.g., the person performing the method or operating the		
operator	sensor.	CI_ResponsibleParty	01
originatingProcess	Used to identify a process that is a source to this process. For example, an earlier processing step.	OM_Process	01
aggregationDuration	A list of the inputs used in the process.  This may be a list of references to the data sets used (e.g., model input series) or an input array to an algorithm.  TM_PeriodDuration		01
verticalDatum	Specifies the datum that is used as the zero point for level measurements. This can be process-specific as opposed the gauge at the actual monitoring point.	CD_VerticalDatum	01
input	A list of the inputs used in the process. This may be a list of references to the data sets used (e.g., model input series) or an input array to an algorithm.	Reference	0*
comment	Comments specific to the process from the operator.	CharacterString	0*
parameter	A definition of the type of process used in the observation. This may be a Sensor, ManualMethod, Algorithm, or Simulation (including models).	NamedValue	0*
processReference	Reference to an external process definition.	Reference	01
processType	A definition of the type of process used in the observation. This may be a Sensor, ManualMethod, Algorithm, or Simulation (including models).	ProcessTypeCode	11

# 6.19 Requirements Class: Timeseries Metadata

Requirements Class		
http://www.opengis	.net/spec/timeseriesml/1.3/req/xsd-metadata	
Name	Timeseries Metadata	

Target Type	XML encoding
Dependency	http://www.opengis.net/spec/timeseriesml/1.3/req/xsd-xml-rules
Dependency	http://www.opengis.net/spec/timeseries/1.3/req/uml-timeseries-core
Dependency	http://www.opengis.net/spec/timeseries/1.3/req/uml-measurement-metadata
Dependency	http://www.opengis.net/spec/timeseries/1.3/req/uml-categorical-metadata
	/req/xsd-metadata/timeseries-metadata
Requirement	Metadata about the entire timeseries shall be provided using the tsml:TimeSeriesMetadata type.
	/req/xsd-metadata/point-metadata
Requirement	Metadata about individual data points shall be provided using the tsml:PointMetadata type
	/req/xsd-metadata/timeseries-comments
Requirement	Comments about the timeseries may be provided using the tsml:CommentBlock type.
	/req/xsd-metadata/timeseries-metadata-extension
Requirement	Metadata about a domain range timeseries shall be provided using the tsml:TimeseriesMetadataExtension type.

## 6.19.1 Requirements class overview

This requirement captures metadata requirements common across all timeseries classes.

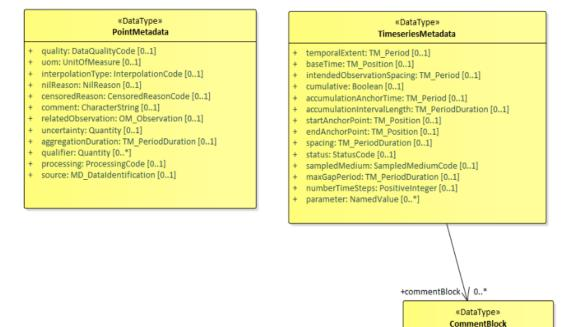


Figure 7 - TimeSeries Metadata XMLSchema Implementation

The XML Schema Implementation collapses many of the conceptual model metadata classes together for simplicity of encoding. There are three metadata classes:

- ObservationMetadata: Metadata about the whole timeseries observation;
- TimeseriesMetadata: Metadata about the whole timeseries or individual regularly spaced segments of an irregularly spaced whole timeseries; and
- PointMetadata: Metadata about individual points in the timeseries. PointMetadata may be set to a default across the whole timeseries and over-ridden for individual points.

+ applicablePeriod: TM\_Period + comment: CharacterString

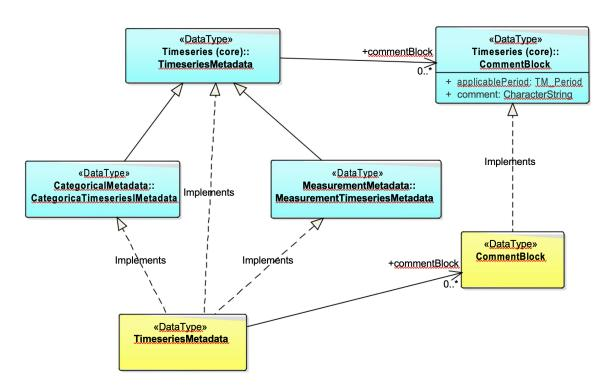


Figure 8 - Mapping of TimeseriesMetadata and CommentBlock to Conceptual Model

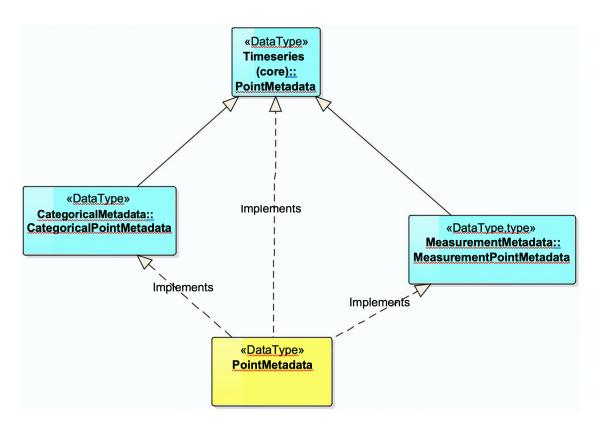


Figure 9 - Mapping of XML Schema PointMetadata to Conceptual Model

#### 6.19.2 CommentBlock properties

Comment blocks may be used to make comment about the timeseries. Each comment applies to a specified period of the timeseries (it could apply to the whole timeseries).

Property	Definition	Data types and values	Multiplicity
applicablePeriod	The time period to which the comment applies.	TM_Period	11
comment	Free text comment about some aspect of the timeseries.	CharacterString	11

#### 6.19.3 PointMetadata properties

Metadata relating to individual data points (can be set to a default for the whole timeseries).

Property	Definition	Data types and values	Multiplicity
quality	This property is for specifying a quality assertion using the TimeseriesML 1.3 defined concepts of quality as described in the DataQualityCode list. When a non-standard quality code is required a SWE Qualifier property shall be used.	DataQualityCode	01
uom	Unit of measure for the point data (typically a default will apply to the whole timeseries).  UnitOfMeasure		01
interpolationType	Defines the nature of the relationship between the time instant and the recorded value. For example, the value may represent an average across the time period since the last point (average in preceding interval). This value should be taken from the InterpolationCode list. The interpolation type is defined per point within the time series as it is possible for this to change mid series. Within the XML encoding it is possible to set a default interpolation for the series.	InterpolationCode	01
nilReason	This property describes the reason that a point has been identified as null. This provides context for interpreting null points (e.g., missing, withheld, etc.).	NilReason	01
censoredReason	Used to indicate the reason the value has been censored (e.g., below a threshold).	CensoredReasonCode	01

	Context information that does not fit into a controlled list of qualifiers, processing or quality information is often provided in free text per point. The comment property provides a placeholder for such textual		
comment	information.	CharacterString	01
	This property allows for a quantitative assertion of the estimated uncertainty of the measurement value. The term uncertainty is used here in line with 'measurement uncertainty' as defined in the International Vocabulary of Metrology (VIM3, http://www.bipm.org/en/publications/guid es/vim.html), however it is acknowledged that it is still quite common practice (e.g., in instrument specifications) for the word accuracy to be used in place of		
uncertainty	uncertainty.	Quantity	01
relatedObservation	This property allows individual points to be associated with related observations. This is used when a timeseries consists of interleaved observations from different sources and understanding the relationship to existing observation(s) is important.	OM_Observation	01
aggregationDuration	Specifies the time period over which the values have been aggregated. E.g., 15 minutely.	TM_PeriodDuration	01
qualifier	A more loosely-typed qualifier that allows assertions using the SWE Common union (quality, categories etc.)	Quantity	0*
processing	A code item indicating the processing that has occurred to the point.	ProcessingCode	01
source	A code item indicating the processing that has occurred to the point. By reference only.	MD_DataIdentification	01

## **6.19.4** TimeseriesMetadata properties

Metadata applicable to the whole timeseries or individual regularly spaced segments of an irregularly spaced whole timeseries.

Property	Definition	Data types and values	Multiplicity
commentBlock	Comment blocks may be used to make comment about the timeseries. Each comment applies to a specified period of the	CommentBlock	0*

	timeseries (it could apply to the whole timeseries).		
	The extent of the temporal domain		
	of the timeseries. As the domain of the timeseries is temporal, the temporalExtent is a time period		
	defining the start and end of its temporal domain (i.e., the start and end of the timeseries). Note that this often the same as the		
	phenomenon time as specified in the OM_Observation; it is still useful here for timeseries that are		
temporalExtent	described separately from an OM_Observation header.	TM_Period	01
	Timeseries that are regularly spaced, such as those that are generated from automatic sensors, can be represented without specifying the individual time		
	instant for each point. The <i>spacing</i> property of the time series is used to specify the time between points. This is then used as the spacing for each point encountered, starting		
baseTime	from the time set by baseTime.	TM_Position	01
	The extent of the temporal domain of the timeseries. As the domain of the timeseries is temporal, the temporalExtent is a time period		
	defining the start and end of its temporal domain (i.e., the start and end of the timeseries). Note that this often the same as the		
	phenomenon time as specified in the OM_Observation; it is still useful here for timeseries that are described separately from an		
intendedObservationSpacing	OM_Observation header.	TM_Period	01
	This boolean property indicates whether the series is sequentially increasing and accumulates over time; i.e., each value is added to the last so the value represents the		
cumulative	total of a value since accumulation began.	Boolean	01
accumulationAnchorTime	Defines the time at which accumulation begins. e.g., 9am.	TM_Period	01
accumulationIntervalLength	Defines the length of time over which accumulation is recorded e.g., 24 hours	TM_PeriodDuration	01

startAnchorPoint	StartAnchorPoint specifies a 'ghost' point to allow the first value of the timeseries to be interpolated correctly.	TM_Position	01
endAnchorPoint	EndAnchorPoint specifies a 'ghost' point to allow the last value of the timeseries to be interpolated correctly.	TM_Position	01
spacing	The time between points in a regularly spaced timeseries.	TM_PeriodDuration	01
status	Indicates the statues of the observation. E.g., unreleased, verified etc.	StatusCode	01
sampledMedium	Indicates the medium that was sampled. E.g., water, air, etc.	SampledMediumCode	01
maxGapPeriod	When any analysis is run over a timeseries it is important to know if it is possible to interpolate between any two adjoining points. If the join period between two adjoining points is greater than the maxGapPeriod then the series should not be interpolated between these adjoining points.	TM_PeriodDuration	01
numberTimeSteps	The number of time steps in a timeseries, or each homogenous (regularly spaced) segment of an irregularly spaced whole timeseries.	Integer	01
Parameter	This is a named value extension point that allows extra metadata to be added at the timeseries level. The parameters here are soft-typed (i.e., this standard does not define the properties semantics). Commonly used parameters here would be future candidates for definition within later versions or community extensions.	NamedValue	0*

# **Annex A:** Conformance Class Abstract Test Suite (Normative)

#### A.1 Conformance class: XML Rules

	Conformance Class			
http://www.openg	is.net/spec/timeseriesml	/1.3/conf/xsd-xml-rules		
Dependency	http://www.w3.org/TR/xmlschema-2			
Dependency	http://standards.iso.c	org/iso/8601/2004/4		
Dependency	http://www.opengis.	net/doc/IS/GML/3.2#clause-2.4		
Dependency	http://www.opengis.	net/spec/GML/3.3/req/definitions		
Dependency	http://www.opengis.	net/spec/SWE/2.0/req/xsd-simple-components		
	/conf/timeseriesml/1	.3/req/xsd-xml-rules/iso8601-time		
	Requirement /req/timeseriesml/1.3/req/xsd-xml-rules/iso8601-time			
	Test Purpose	Verify that all time instants are valid according to the XML Schema implementation of ISO8601.		
	Test Method	Validate the content of each time element against the XML Schema dateTime content type, available here http://www.w3.org/TR/xmlschema-2/#schema. Pass if no errors are reported. Fail otherwise.		
	/conf/timeseriesml/1	.3/req/xsd-xml-rules/time-zone		
	Requirement	/req/timeseriesml/1.3/req/xsd-xml-rules/time-zone		
	Test Purpose	Verify that all time instants include a time zone specifier.		
	Test Method	Validate the XML document using the Schematron document http://schemas.opengis.net/tsml/1.3/schematron/xsd-xml-rules.sch. Pass if no errors are reported for the "time-zone" test. Fail otherwise.		
	/conf/timeseriesml/1	.3/req/xsd-xml-rules/unit-of-measure		
	Requirement	/req/timeseriesml/1.3/req/xsd-xml-rules/unit-of-measure		
	Test Purpose	Verify that all time units are specified using the UCUM units system.		

Test Method	Inspect the XML document and ensure all units of measure are valid according to UCUM. Fail otherwise. (No automated check against UCUM currently available).		
/conf/timeseriesml/1	/conf/timeseriesml/1.3/req/xsd-xml-rules/swe-types		
Requirement	/req/timeseriesml/1.3/req/xsd-xml-rules/swe-types		
	Ensure that only applicable SWE types are used. Some SWE types are related specifically to the SWE encoding style, which is not used. Verify that following SWE elements are not used in the encoding:		
	- swe:quality(AbstractSimpleComponentType)		
	- swe:nilValues (AbstractSimpleComponentType)		
	- swe:constraint (QuantityType, QuantityRangeType, CategoryType)		
	Verify the following SWE attributes are not used:		
Test Purpose	- 'optional' and 'updatable' from the base type 'AbstractDataComponent'		
Test Method	Validate the XML document using the Schematron document http://schemas.opengis.net/tsml/1.3/schematron/xsd-xml-rules.sch. Pass if no errors are reported for the "swe-types" test. Fail otherwise.		
/conf/timeseriesml/1.3/rec/xsd-xml-rules/xlink-title			
Requirement	/req/timeseriesml/1.3/ <b>rec</b> /xsd-xml-rules/xlink-title		
Test Purpose	Verify that an element using a xlink:href to encode reference a controlled vocabulary item also encodes a xlink:title attribute with a text description of the referenced item.		
Test Method	Validate the XML document using the Schematron document http://schemas.opengis.net/tsml/1.3/schematron/xsd-xml-rules.sch.  Pass if no errors are reported for the "xlink-title" test. Report otherwise.		
/conf/timeseriesml/1	.3/rec/xsd-xml-rules/vocabulary-references		
Requirement	/req/timeseriesml/1.3/rec/xsd-xml-rules/vocabulary-references		
/conf/timeseriesml/1	.3/rec/xsd-xml-rules/xlink-valid-local-reference		
Requirement	/req/timeseriesml/1.3/ <b>rec</b> /xsd-xml-rules/xlink-valid-local-reference		

Test Purpose	Verify that the element referenced by a local xlink:href reference exists.
	Validate the XML document using the Schematron document http://schemas.opengis.net/tsml/1.3/schematron/xsd-xml-rules.sch. Pass if no errors are reported for the "xlink-valid-local-reference" test. Report otherwise.

## A.2 Conformance class: Timeseries Observation

		Conformance Class
http://www.opengi	is.net/spec/timeseriesm	nl/1.3/conf/xsd-timeseries-observation
Dependency	http://www.opengis	.net/spec/OMXML/2.0/req/observation
Dependency	http://www.opengis	.net/spec/timeseries/1.3/req/uml-timeseries-observation
Dependency	http://www.opengis	.net/spec/timeseries/1.3/req/uml-domain-range-timeseries-observation
Dependency	http://www.opengis observation	.net/spec/timeseries/1.3/req/uml-categorical-domain-range-timeseries-
Dependency	http://www.opengis.net/spec/timeseries/1.3/req/uml-measurement-domain-range-timeseries-observation	
Dependency	http://www.opengis.net/spec/timeseries/1.3/req/uml-timeseries-tvp-observation	
Dependency	http://www.opengis.net/spec/timeseries/1.3/req/uml-categorical-timeseries-tvp-observation	
Dependency	http://www.opengis.net/spec/timeseries/1.3/req/uml-measurement-timeseries-tvp-observation	
Dependency	http://www.opengis.net/spec/timeseriesml/1.3/req/xsd-xml-rules	
	/conf/timeseriesml/1.3/req/xsd-timeseries-observation/procedure	
	Requirement	/req/timeseriesml/1.3/req/xsd-timeseries-observation/procedure
	Test Purpose	Verify that the om:procedure element has a value that matches the content model defined by tsml:ObservationProcess or an appropriate reference is used.
	Test Method	Validate the XML document using the Schematron document <a href="http://schemas.opengis.net/tsml/1.3/schematron/xsd-timeseries-">http://schemas.opengis.net/tsml/1.3/schematron/xsd-timeseries-</a> observation.sch. Pass if no errors are reported for the "procedure" test. Fail otherwise.
	/conf/timeseriesml/	1.3/req/xsd-timeseries-observation/phenomenonTime

Requirement	/req/timeseriesml/1.3/req/xsd-timeseries- observation/phenomenonTime
Test Purpose	Verify that the phenomenon time describes the temporal extent of the observation result.
Test Method	Validate the XML document using the Schematron document http://schemas.opengis.net/tsml/1.3/schematron/xsd-timeseries-observation.sch. Pass if no errors are reported for the "phenomenonTime" test. Fail otherwise.

## A.3 Conformance class: Timeseries (TVP) Observation

Conformance Class  http://www.opengis.net/spec/timeseriesml/1.3/conf/xsd-timeseries-tvp-observation		
/conf/timeseriesml/1.3/req/xsd-timeseries-tvp-observation/result		
Requirement	/req/timeseriesml/1.3/req/xsd-timeseries-tvp-observation/result	
Test Purpose	Verify that the om:result element has a value that matches the content model defined by tsml:TimeseriesTVPType or is in the substitution group tsml:TimeseriesTVP.	
Test Method	Validate the XML document using the Schematron document http://schemas.opengis.net/tsml/1.3/schematron/xsd-timeseries-tvp-observation.sch. Pass if no errors are reported. Fail otherwise.	

## A.4 Conformance class: Categorical Timeseries (TVP) Observation

Conformance Class		
http://www.opengis.net/spec/timeseriesml/1.3/conf/xsd-categorical-timeseries-tvp-observation		
/conf/timeseriesml/1.3/req/xsd-categorical-timeseries-tvp-observation/result		
	Requirement	/req/timeseriesml/1.3/req/xsd-categorical-timeseries-tvp- observation/result

	Verify that the om:result element has a value that matches the content model defined by tsml:CategoricalTVPType or is in the substitution group tsml:CategoricalTVP.
	Validate the XML document using the Schematron document http://schemas.opengis.net/tsml/1.3/schematron/xsd-categorical-timeseries-tvp-observation.sch. Pass if no errors are reported. Fail otherwise.

## A.5 Conformance class: Measurement Timeseries (TVP) Observation

Conformance Class		
http://www.opengis.net/spec/timeseriesml/1.3/conf/xsd-measurement-timeseries-tvp-observation		
/conf/timeseriesml/1.3/req/xsd-measurement-timeseries-tvp-observation/result		
	Requirement	/req/timeseriesml/1.3/req/xsd-measurement-timeseries-tvp- observation/result
	Test Purpose	Verify that the om:result element has a value that matches the content model defined by tsml:MeasurementTVPType or is in the substitution group tsml:MeasurementTVP.
	Test Method	Validate the XML document using the Schematron document http://schemas.opengis.net/tsml/1.3/schematron/xsd-measurement-timeseries-tvp-observation.sch. Pass if no errors are reported. Fail otherwise.

## A.6 Conformance class: Timeseries (Domain Range) Observation

Conformance Class		
http://www.opengis.net/spec/timeseriesml/1.3/conf/xsd-timeseries-domain-range-observation		
/conf/timeseriesml/	/conf/timeseriesml/1.3/req/xsd-timeseries-domain-range-observation/result	
Requirement	/req/timeseriesml/1.3/req/xsd-timeseries-domain-range- observation/result	
Test Purpose	Verify that the om:result element has a value that matches the content model defined by tsml:TimeseriesDomainRangeType or is in the substitution group tsml:TimeseriesDomainRange.	

Test Method	Validate the XML document using the Schematron document http://schemas.opengis.net/tsml/1.3/schematron/xsd-timeseries-domain-range-observation.sch. Pass if no errors are reported. Fail otherwise.
-------------	---

#### A.7 Conformance class: Categorical Timeseries (Domain Range) Observation

Conformance Class			
http://www.opengis.n	http://www.opengis.net/spec/timeseriesml/1.3/conf/xsd-categorical-timeseries-domain-range-observation		
/conf/timeseriesml/1.3/req/xsd-categorical-timeseries-domain-range-observation/result			
	Requirement	/req/timeseriesml/1.3/req/xsd-categorical-timeseries-domain-range- observation/result	
	Test Purpose	Verify that the om:result element has a value that matches the content model defined by tsml:TimeseriesDomainRangeType or is in the substitution group tsml:TimeseriesDomainRange and that all the range elements are of type Category.	
	Test Method	Validate the XML document using the Schematron document http://schemas.opengis.net/tsml/1.3/schematron/xsd-categorical-timeseries-domain-range-observation.sch. Pass if no errors are reported. Fail otherwise.	

## A.8 Conformance class: Measurement Timeseries (Domain Range) Observation

Conformance Class			
http://www.opengis.n	http://www.opengis.net/spec/timeseriesml/1.3/conf/xsd-measurement-timeseries-domain-range-observation		
/conf/timeseriesml/1.3/req/xsd-measurement-timeseries-domain-range-observation/result			
	Requirement	/req/timeseriesml/1.3/req/xsd-measurement-timeseries-domain-range- observation/result	
	Test Purpose	Verify that the om:result element has a value that matches the content model defined by tsml:TimeseriesDomainRangeType or is in the substitution group tsml:TimeseriesDomainRange and that all the range elements are of type Quantity.	
	Test Method	Validate the XML document using the Schematron document http://schemas.opengis.net/tsml/1.3/schematron/xsd-measurement-timeseries-domain-range-observation.sch. Pass if no errors are reported. Fail otherwise.	

#### A.9 Conformance class: Timeseries encoded as Time-Value Pairs

Conformance Class		
http://www.opengis.net/spec/timeseriesml/1.3/conf/xsd-timeseries-tvp		
Dependency	http://www.opengis.net/spec/timeseries/1.3/req/uml-timeseries-core	
Dependency	http://www.opengis	.net/spec/timeseries/1.3/req/uml-timeseries-tvp
Dependency	http://www.opengis	.net/spec/timeseries/1.3/req/uml-categorical-timeseries-tvp
Dependency	http://www.opengis	.net/spec/timeseries/1.3/req/uml-measurement-timeseries-tvp
Dependency	http://www.opengis	.net/spec/timeseriesml/1.3/req/xsd-xml-rules
	/conf/timeseriesml/1.3/req/xsd-timeseries-tvp/valid	
	Requirement	/req/timeseriesml/1.3/req/xsd-timeseries-tvp/valid
	Test Purpose	Verify that the XML instance is a valid timeseries.
	Test Method	Validate the XML document using the XML Schema document http://schemas.opengis.net/tsml/1.3/timeseriesTVP.xsd. Pass if no errors are reported. Fail otherwise.
	/conf/timeseriesml/	1.3/req/xsd-timeseries-tvp/time-increasing
	Requirement	/req/timeseriesml/1.3/req/xsd-timeseries-tvp/time-increasing
	Test Purpose	Verify that each point in the timeseries is increasing in time.
	Test Method	Inspect the value of each tsml:time element in the series and ensure the time instant is after the previous tsml:time instant.
	/conf/timeseriesml/	1.3/req/xsd-timeseries-tvp/record-homogenous
	Requirement	/req/timeseriesml/1.3/req/xsd-timeseries-tvp/record-homogenous
	Test Purpose	Verify that the record type for each point in the series is the same. E.g., all of type MeasurementTVP or CategoricalTVP.
	Test Method	Validate the XML document using the XML Schema document http://schemas.opengis.net/tsml/1.3/timeseriesTVP.xsd. Pass if no errors are reported. Fail otherwise.
	/conf/timeseriesml/	1.3/req/xsd-timeseries-tvp/domain-time

Requirement	/req/timeseriesml/1.3/req/xsd-timeseries-tvp/domain-time
Test Purpose	Verify that the XML instance is a valid coverage timeseries consisting of single temporal element.
Test Method	Validate the XML document using the XML Schema document http://schemas.opengis.net/tsml/1.3/timeseriesTVP.xsd. Pass if no errors are reported. Fail otherwise.
/conf/timeseriesml/1	.3/req/xsd-timeseries-tvp/default-point-metadata
Requirement	/req/timeseriesml/1.3/req/xsd-timeseries-tvp/default-point-metadata
Test Purpose	Ensure the default metadata is applied to each point in the timeseries unless it has been overridden.
Test Method	This requirement describes the logic for defaulting behavior.  Conformance is to be tested when creating or parsing the instance document, rather than directly on an instance document.
/conf/timeseriesml/1	.3/req/xsd-timeseries-tvp/equidistant-encoding
Requirement	/req/timeseriesml/1.3/req/xsd-timeseries-tvp/equidistant-encoding
Test Purpose	Ensure the equidistant timeseries metadata has been sufficiently defined.
Test Method	Validate the XML document using the Schematron document <a href="http://schemas.opengis.net/tsml/1.3/schematron/xsd-timeseries-tvp.sch">http://schemas.opengis.net/tsml/1.3/schematron/xsd-timeseries-tvp.sch</a> . Pass if no errors are reported for the 'equidistant-encoding' test. Fail otherwise.
/conf/timeseriesml/1	I <u>.3/req/xsd-timeseries-tvp/time-mandatory</u>
Requirement	/req/timeseriesml/1.3/req/xsd-timeseries-tvp/time-mandatory
Test Purpose	Ensure that the time component of the timeseries coverage is sufficiently specified. Ensure each point in the series has a time specified, either through definition of an equidistant series or explicitly for each point.
Test Method	Validate the XML document using the Schematron document <a href="http://schemas.opengis.net/tsml/1.3/schematron/xsd-timeseries-tvp.sch">http://schemas.opengis.net/tsml/1.3/schematron/xsd-timeseries-tvp.sch</a> . Pass if no errors are reported for the 'equidistant-encoding' test. Fail otherwise.
/conf/timeseriesml/1	I .3/req/xsd-timeseries-tvp/null-value
Requirement	/req/timeseriesml/1.3/req/xsd-timeseries-tvp/null-value

	1
Test Purpose	Ensure that @xsi:nil = 'true' is specified for each point that is defined as null.
	Validate the XML document using the Schematron document
Test Method	http://schemas.opengis.net/tsml/1.3/schematron/xsd-timeseries-tvp.sch. Pass if no errors are reported for the 'null-value' test. Fail otherwise.
/conf/timeseriesml/1	.3/req/xsd-timeseries-tvp/null-point-reason
Requirement	/req/timeseriesml/1.3/req/xsd-timeseries-tvp/null-point-reason
Test Purpose	Ensure that a reason is specified for each point that is defined as null.
Test Method	Validate the XML document using the Schematron document <a href="http://schemas.opengis.net/tsml/1.3/schematron/xsd-timeseries-tvp.sch">http://schemas.opengis.net/tsml/1.3/schematron/xsd-timeseries-tvp.sch</a> . Pass if no errors are reported for the 'null-point-reason' test. Fail otherwise.
/conf/timeseriesml/1	.3/rec/xsd-timeseries-tvp/nil-reason-vocab
Requirement	/req/timeseriesml/1.3/rec/xsd-timeseries-tvp/nil-reason-vocab
Test Purpose	Ensure that where a nilreason is provided it comes from the OGC nils vocabulary at http://www.opengis.net/def/nil/
	Validate the XML document using the Schematron document http://schemas.opengis.net/tsml/1.3/schematron/xsd-timeseries-
Test Method	typ.sch. Pass if no errors are reported for the 'nil-reason-vocab' test.  Fail otherwise

# A.10 Conformance class: Categorical (TVP) Timeseries

Conformance Class		
http://www.opengis.net/spec/timeseriesml/1.3/conf/xsd-categorical-timeseries-tvp		
/conf/timeseriesml/1.	/conf/timeseriesml/1.3/req/xsd-categorical-timeseries-tvp/value-category	
Requirement	/req/timeseriesml/1.3/req/xsd-categorical-timeseries-tvp/value-category	
Test Purpose	Verify that each point in the timeseries has a value-type of a category.	

	Validate the XML document using the XML Schema document http://schemas.opengis.net/tsml/1.3/timeseriesTVP.xsd and the Schematron document http://schemas.opengis.net/waterml/2.0/xsd-categorical-timeseries-tvp.sch. Pass if no errors are reported. Fail otherwise.
--	--

## A.11 Conformance class: Measurement (TVP) Timeseries

Conformance Class		
http://www.opengis.net/spec/timeseriesml/1.3/conf/xsd-measurement-timeseries-tvp		
/conf/timeseriesml/1.3/req/xsd-measurement-timeseries-tvp/value-measure		
	<b>D</b> •	/req/timeseriesml/1.3/req/xsd-measurement-timeseries-tvp/value- measure
	Test Purpose	Verify that each point in the timeseries has a value-type of a measure.
		Validate the XML document using the XML Schema document http://schemas.opengis.net/tsml/1.3/timeseriesTVP.xsd. Pass if no errors are reported. Fail otherwise.

## A.12 Conformance class: Timeseries encoded as Domain Range

Conformance Class			
http://www.opengi	http://www.opengis.net/spec/timeseriesml/1.3/conf/xsd-timeseries-dr		
Dependency	http://www.opengis.net/doc/GML/GMLCOV/1.0.1#clause-6		
Dependency	http://www.opengis.net/spec/timeseriesml/1.3/req/xsd-xml-rules		
Dependency	http://www.opengis.net/spec/timeseries/1.3/req/uml-timeseries-core		
Dependency	http://www.opengis.net/spec/timeseries/1.3/req/uml-timeseries-domain-range		
Dependency	http://www.opengis.net/spec/timeseries/1.3/req/uml-measurement-timeseries-domain-range		
Dependency	http://www.opengis.net/spec/timeseries/1.3/req/uml-categorical-timeseries-domain-range		

/conf/timeseriesi	/conf/timeseriesml/1.3/req/xsd-timeseries-dr/valid	
Requiremen	t /req/timeseriesml/1.3/req/xsd-timeseries-dr/valid	
Test Purpos	e Verify that the XML instance is a valid timeseries.	
Test Method	Validate the XML document using the XML Schema document http://schemas.opengis.net/tsml/1.3/timeseriesDR.xsd. Pass if no errors are reported. Fail otherwise.	
/conf/timeseriesi	ml/1.3/req/xsd-timeseries-dr/time-increasing	
Requiremen	req/timeseriesml/1.3/req/xsd-timeseries-dr/time-increasing	
Test Purpos	Verify that each point in the timeseries is increasing in time.	
Test Method	Inspect the value of each element in the coverage domain and ensure the time instant is after the previous instant.	
/conf/timeseriesi	ml/1.3/req/xsd-timeseries-dr/record-homogenous	
Requiremen	req/timeseriesml/1.3/req/xsd-timeseries-dr/record-homogenous	
Test Purpos	Verify that the record type for each point in the series is the same.	
Test Method	Validate the XML document using the XML Schema document http://schemas.opengis.net/tsml/1.3/timeseriesDR.xsd. Pass if no errors are reported. Fail otherwise.	
/conf/timeseriesi	ml/1.3/req/xsd-timeseries-dr/domain-time	
Requiremen	/req/timeseriesml/1.3/req/xsd-timeseries-dr/domain-time	
Test Purpos	Verify that the XML instance is a valid coverage timeseries consisting of single temporal element.	
Test Method	Validate the XML document using the XML Schema document http://schemas.opengis.net/tsml/1.3/timeseriesDR.xsd. Pass if no errors are reported. Fail otherwise.	
/conf/timeseriesi	ml/1.3/req/xsd-timeseries-dr/default-point-metadata	
Requiremen	req/timeseriesml/1.3/req/xsd-timeseries-dr/default-point-metadata	
Test Purpos	Ensure the default metadata is applied to each point in the timeseries unless it has been overridden.	

Test Method	This requirement describes the logic for defaulting behavior.  Conformance is to be tested when creating or parsing the instance document, rather than directly on an instance document.
-------------	--

## A.13 Conformance class: Collection

	Conformance Class		
http://www.openg	gis.net/spec/timeseriesr	nl/1.3/conf/xsd-collection	
Dependency	http://www.opengis.net/spec/timeseries/1.3/req/uml-collection		
Dependency	http://www.opengis.	net/spec/timeseries/1.3/req/uml-sampling-feature-collections	
Dependency	http://www.opengis.net/spec/timeseriesml/1.3/req/xsd-xml-rules		
	/conf/timeseriesml/1.3/req/xsd-collection/valid		
	Requirement	/req/timeseriesml/1.3/req/xsd-collection/valid	
	Test Purpose	Verify that the tsml:Collection is valid.	
	Test Method	Validate the XML document using the XML Schema document http://schemas.opengis.net/tsml/1.3/collection.xsd. Pass if no errors are reported. Fail otherwise.	
	/conf/timeseriesml/1.3/req/xsd-collection/sampling-feature-single		
	Requirement /req/timeseriesml/1.3/req/xsd-collection/sampling-feature-single		
	Test Purpose	Verify that each point in the timeseries is increasing in time.	
	Test Method	Verify that the tsml:samplingFeatureMember element has a value that matches the content model defined by sams:SF_SamplingFeature (or derivative) or an appropriate reference is used.	
	/conf/timeseriesml/1	.3/req/xsd-collection/sampling-feature-group	
	Requirement	/req/timeseriesml/1.3/req/xsd-collection/sampling-feature-group	
	Test Purpose	Verify that the record type for each point in the series is the same.	
	Test Method	Verify that the tsml:samplingFeatureMember element has a value that matches the content model defined by sams:SF_SamplingFeatureCollection or an appropriate reference is used.	

## A.14 Conformance class: MonitoringFeature

Conformance Class		
http://www.opengis.net/spec/timeseriesml/1.3/conf/xsd-monitoring-feature		
Dependency	http://www.opengis.net/spec/timeseries/1.3/req/uml-monitoring-feature	
Dependency	http://www.opengis.net/spec/timeseriesml/1.3/req/xsd-xml-rules	
	/conf/timeseriesml/1.3/req/xsd-monitoring-feature/valid	
	Requirement	/req/timeseriesml/1.3/req/xsd-monitoring-feature/valid
	Test Purpose	Verify that the tsml:Collection is valid.
	Test Method	Verify that the tsml:MonitoringFeature is valid. Validate the XML document using the XML Schema document <a href="http://schemas.opengis.net/tsml/2.0/monitoringFeature.xsd">http://schemas.opengis.net/tsml/2.0/monitoringFeature.xsd</a> . Pass if no errors are reported. Fail otherwise.

## **A.15** Conformance class: MonitoringFeature as Feature of Interest

Conformance Class			
http://www.opengis	http://www.opengis.net/spec/timeseriesml/1.3/conf/xsd-monitoring-feature-feature-of-interest		
Dependency	http://www.opengis.net/spec/OMXML/2.0/req/observation		
Dependency	http://www.opengis.net/spec/timeseries/1.3/req/uml-timeseries-observation		
Dependency	http://www.opengis.net/spec/timeseries/1.3/req/uml-monitoring-feature-foi		
Dependency	http://www.opengis.net/spec/timeseriesml/1.3/req/xsd-xml-rules		
	/conf/timeseriesml/1.3/req/xsd-monitoring-feature-feature-of-interest/featureOfInterest		
	Requirement	/req/timeseriesml/1.3/req/xsd-monitoring-feature-feature-of- interest/featureOfInterest	
	Test Purpose	Verify that the om:featureOfInterest element has a value that matches the content model defined by tsml:MonitoringFeature.	

Test Method	Validate the XML document using the Schematron document http://schemas.opengis.net/tsml/1.3/schematron/xsd-monitoring-feature-feature-of-interest.sch. Pass if no errors are reported. Fail otherwise.
-------------	--

#### A.16 Conformance class: ObservationProcess

Conformance Class		
http://www.opengis.net/spec/timeseriesml/1.3/conf/xsd-observation-process		
Dependency	http://www.opengis.net/spec/timeseries/1.3/req/uml-observation-process	
Dependency	http://www.opengis.net/spec/timeseriesrml/1.3/req/xsd-xml-rules	
	/conf/timeseriesml/1.3/req/xsd-observation-process/valid	
	Requirement	/req/timeseriesml/1.3/req/xsd-observation-process/valid
	Test Purpose	Verify that the tsml:ObservationProcess is valid.
	Test Method	Validate the XML document using the XML Schema document <a href="http://schemas.opengis.net/tsml/1.3/observationProcess.xsd">http://schemas.opengis.net/tsml/1.3/observationProcess.xsd</a> . Pass if no errors are reported. Fail otherwise.

#### A.17 Conformance class: Timeseries Metadata

Conformance Class			
http://www.opengis.net/spec/timeseriesml/1.3/conf/xsd-metadata			
Dependency	http://www.opengis.net/spec/timeseriesml/1.3/req/xsd-xml-rules		
Dependency	http://www.opengis.net/spec/timeseries/1.3/req/uml-timeseries-core		
Dependency	http://www.opengis.net/spec/timeseries/1.3/req/uml-measurement-metadata		
Dependency	http://www.opengis.net/spec/timeseries/1.3/req/uml-categorical-metadata		
	/conf/timeseriesml/1.3/req/xsd-metadata/timeseries-metadata		
	Requirement	/req/timeseriesml/1.3/req/xsd-metadata/timeseries-metadata	

Test Purpose	Verify that the tsml:Timeseries/tsml:metadata element has a value that matches the content model defined by tsml:TimeseriesMetadata.		
Test Method	Validate the XML document using the XML Schema Document http://schemas.opengis.net/tsml/1.3/timeseriesTVP.xsd. Pass if no errors are reported. Fail otherwise.		
/conf/timeseriesm	f/timeseriesml/1.3/req/xsd-metadata/point-metadata		
Requirement	/req/timeseriesml/1.3/req/xsd-metadata/point-metadata		
Test Purpose	Verify that the tsml:CategoricalTVP/tsml:metadata and tsml:MeasurementTVP/tsml:metadata elements have a value that matches the content model defined by tsml:PointMetadata.		
Test Method	Validate the XML document using the XML Schema Document http://schemas.opengis.net/tsml/1.3/timeseriesTVP.xsd. Pass if no errors are reported. Fail otherwise.		
/conf/timeseriesm	/conf/timeseriesml/1.3/req/xsd-metadata/timeseries-comments		
Requirement	/req/timeseriesml/1.3/req/xsd-metadata/timeseries-comments		
Test Purpose	Verify that the tsml:TimeseriesMetadata/tsml:commentBlock element has a value that matches the content model defined by tsml:TimeseriesMetadata.		
Test Method	Validate the XML document using the XML Schema Document <a href="http://schemas.opengis.net/tsml/1.3/timeseriesMetadata.xsd">http://schemas.opengis.net/tsml/1.3/timeseriesMetadata.xsd</a> . Pass if no errors are reported. Fail otherwise.		
/conf/timeseriesm	1/1.3/req/xsd-metadata/timeseries-metadata-extension		
Requirement	/req/timeseriesml/1.3/req/xsd-metadata/timeseries-metadata-extension		
Test Purpose	Verify that the tsml:TimeseriesDomainRange/tsml:metadata element has a value that matches the content model defined by tsml:TimeseriesMetadataExtension.		
Test Method	Validate the XML document using the XML Schema Document http://schemas.opengis.net/tsml/1.3/timeseriesDR.xsd. Pass if no errors are reported. Fail otherwise.		

#### **Annex B:** Codelists (informative)

This annex contains copies of codelists that are initially defined in the OGC Timeseries Profile of Observations and Measurements and used in the TimeseriesML XML encoding.

They are reproduced in this standard for convenience only. The normative definitions are not maintained in this standard.

Normative definitions can be found at http://opengis.net/def/timeseries/1.3 and are maintained outside of this specification.

#### **B.1** DataQualityCode Codelist

Terms in this codelist are used to indicate the quality of individual data points.

Table 5 - Values from the DataQualityCode codelist

Code	Label	Definition
http://opengis.net/def/timeseries/1.3/ DataQualityCode/Good	Good	The data has been examined and represents a reliable measurement.
http://opengis.net/def/timeseries/1.3/ DataQualityCode/Suspect	Suspect	The data should be treated as suspect.
http://opengis.net/def/timeseries/1.3/ DataQualityCode/Estimate	Estimate	The data is an estimate only, not a direct measurement.
http://opengis.net/def/timeseries/1.3/ DataQualityCode/Poor	Poor	The data should be considered as low quality and may have been rejected.
http://opengis.net/def/timeseries/1.3/ DataQualityCode/Unchecked	Unchecked	The data has not been checked by any qualitative method.
http://opengis.net/def/timeseries/1.3/ DataQualityCode/Missing	Missing	The data is missing.

#### **B.2** InterpolationCode Codelist

Terms in this codelist are used to indicate how data should be interpolated between neighboring points in a timeseries.

Table 6 - Values from the InterpolationCode codelist

Code	Label	Definition

http://opengis.net/def/timeseries/1.3/ InterpolationCode/Continuous	Continuous	A continuous time series indicates the observation result is the value of a property at the indicated instant in time. The points are essentially connected and interpolation may occur between points in order to estimate the value of the property between points. The appropriate time spacing between successive points to minimize interpolation errors is related to rate of change (w.r.t. time) of the property.
		The sampling of the property occurs such that it is not possible to regard the series as continuous. The time between samples is too large to classify the measurements as continuous.
http://opengis.net/def/timeseries/1.3/ InterpolationCode/Discontinuous	Discontinuous	Example: An infrequent water sample measuring pH.
		Value represents a total attributed to a specific time instant. This is normally generated from an event-based measuring device.
http://opengis.net/def/timeseries/1.3/ InterpolationCode/InstantTotal	Instant Total	Example: An individual tip of a tipping bucket rain gauge.
http://opengis.net/def/timeseries/1.3/ InterpolationCode/AveragePrec	Average Preceding	Value represents the average value over the preceding interval.
http://opengis.net/def/timeseries/1.3/ InterpolationCode/MaxPrec	Maximum Preceding	Value represents the maximum value that was measured during the preceding time interval.
http://opengis.net/def/timeseries/1.3/ InterpolationCode/MinPrec	Minimum Preceding	Value represents the minimum value that was measured during the preceding time interval.
http://opengis.net/def/timeseries/1.3/ InterpolationCode/PrecTotal	Preceding Total	Value represents the total of measurements taken within the previous time interval.
http://opengis.net/def/timeseries/1.3/ InterpolationCode/AverageSucc	Average Succeeding	Value represents the average value over the following interval.
http://opengis.net/def/timeseries/1.3/ InterpolationCode/TotalSucc	Total Succeeding	Value represents the average value over the following interval.
http://opengis.net/def/timeseries/1.3/ InterpolationCode/MinSucc	Minimum Succeeding	Value represents the minimum value for the following interval.
http://opengis.net/def/timeseries/1.3/ InterpolationCode/MaxSucc	Maximum Succeeding	Value represents the maximum value for the following interval.
http://opengis.net/def/timeseries/1.3/ InterpolationCode/ConstPrec	Constant Preceding	Value is constant in the preceding interval.
http://opengis.net/def/timeseries/1.3/ InterpolationCode/ConstSucc	Constant Succeeding	Value is constant in the succeeding interval.

#### **B.3** ProcessTypeCode Codelist

Terms from this codelist are used to indicate the type of process that was used in an observation.

Table 7 - Values from the ProcessTypeCode codelist

Code	Label	Definition
http://opengis.net/def/timeseries/1.3/ ProcessTypeCode/Algorithm	Algorithm	Timeseries data is generated by applying an algorithm to input data
http://opengis.net/def/timeseries/1.3/ ProcessTypeCode/ManualMethod	Manual Method	Timeseries data is collected manually
http://opengis.net/def/timeseries/1.3/ ProcessTypeCode/Sensor	Sensor	Timeseries data is collected from an automated sensor
http://opengis.net/def/timeseries/1.3/ ProcessTypeCode/Simulation	Simulation	Timeseries is generated from a simulation
http://opengis.net/def/timeseries/1.3/ ProcessTypeCode/Unknown	Unknown	Timeseries is collected or generated by an unknown process

#### **B.4** ProcessingCode Codelist

The contents of this codelist are not defined in the Timeseries Profile. It is a stub for any community or vendor specific codelist that defines processing codes relevant to timeseries observations (for example to indicate what processing level or step has been reached).

#### **B.5** SampledMediumCode Codelist

The contents of this codelist are not defined in the Timeseries Profile. It is a stub for any community or vendor specific codelist that defines codes for sampled media relevant to timeseries observations.

#### **B.6** StatusCode Codelist

The contents of this codelist are not defined in the Timeseries Profile. It is a stub for any community or vendor specific codelist that defines status codes relevant to timeseries observations (for example to indicate what verification checks have taken place).

# Annex C: Mapping of TimeseriesML 1.0 XML Schema types to WaterML2.0 XML Schema types

This annex contains a mapping of the TimeseriesML1.0 XML Schema to the WaterML 2.0 XML Schema.

In the TimeseriesML XML Schema implementation emphasis has been placed on minimizing the number of classes. This has been achieved by a combination of soft typing and by merging classes where appropriate (e.g., ObservationMetadata and TimeseriesMetadata are merged in the Timeseries conceptual model).

WaterML2.0 Part 1 XML Schema Type	TimeseriesML XML Schema Type	Notes
DocumentMetadata  collection.xsd	None	DocumentMetadata has been removed as a separate type. Properties of the WML2 DocumentMetadata class have been included in the TSML Collection.
Collection collection.xsd	Collection  collection.xsd	Addition of DocumentMetadata properties to the Collection type.
SamplingFeatureMember	SamplingFeatureMember	
collection.xsd	collection.xsd	
Timeseries	TimeseriesTVP	
timeseries.xsd	timeseries.xsd	
MeasurementTimeseries  timeseries.xsd	TimeseriesTVP  timeseries.xsd	Soft typing, primary distinction is in the encoding of the time-value pairs.
CategoricalTimeseries  timeseries.xsd	TimeseriesTVP  timeseries.xsd	Soft typing, primary distinction is in the encoding of the time-value pairs.
TimeseriesMetadata	TimeseriesMetadata	
timeseries.xsd	timeseriesMetadata.xsd	
MeasurementTimeseriesMetadata	TimeseriesMetadata	No distinction made between timeseries-level metadata type for Measure
timeseries.xsd	timeseriesMetadata.xsd	and Categoricaltimeseries.

ObservationMetadata timeseriesObservationMetadata.xsd	None	ObservationMetadata has been removed however properties of the class were retained and added to TimeseriesMetadata. ObservationMetadata in WaterML2 specialized 19115 MD_Metadata. 19115 MD_Metadata may still be supplied using the om:metadata association role of OM_Observation.
TVPMetadata	PointMetadata	
timeseries.xsd	timeseriesMetadata.xsd	
TVPMeasurementMetadata  timeseries.xsd	PointMetadata  timeseriesMetadata.xsd	No distinction made between point-level metadata type for Measure and Categorical timeseries. Both use the same PointMetadata type.
DefaultCategoricalTVPMetadata  timeseries.xsd	PointMetadata  timeseriesMetadata.xsd	No distinction made between point-level metadata type for Measure and Categorical timeseries. Both use the same PointMetadata type.
MeasurementTVP	MeasurementTVP	
timeseries.xsd	timeseriesTVP.xsd	
CategoricalTVP	CategoricalTVP	
timeseries.xsd	timeseriesTVP.xsd	
Measure	Measure	
timeseries.xsd	timeseriesTVP.xsd	
CommentBlock	CommentBlock	
timeseries.xsd	timeseriesMetadata.xsd	
ObservationProcess observationProcess.xsd	ObservationProcess observationProcess.xsd	Schema is not restricted to use of ObservationProcess. Any valid derivation of OM_Process or SWE AbstractProcess may be used.

MonitoringPoint  monitoringPoint.xsd	MonitoringFeature monitoringFeature.xsd	No longer restricted to point monitoring features. Same inheritance from SF_SpatialSamplingFeatur e.
TimeZone	TimeZone	
monitoringPoint.xsd	monitoringFeature.xsd	
TimeListSimple		
timeseries-domain-range.xsd	TimeListSimple	
[Informative]	timeseriesDR.xsd	
TimePositionList		
timeseries-domain-range.xsd	TimePositionList	
[Informative]	timeseriesDR.xsd	
AnnotationCoverage		
timeseries-domain-range.xsd	AnnotationCoverage	
[Informative]	timeseriesDR.xsd	
TimeseriesCoverage		
timeseries-domain-range.xsd	None	
[Informative]	timeseriesDR.xsd	No new coverage types are defined.
TimeseriesDomainRange		
timeseries-domain-range.xsd	TimeseriesDomainRange	
[Informative]	timeseriesDR.xsd	
MeasurementTimeseriesCoverage		
timeseries-domain-range.xsd		
[Informative]	None	No new coverage types are defined.
MeasurementTimeseriesDomainRange		
timeseries-domain-range.xsd	TimeseriesDomainRange	
[Informative]	timeseriesDR.xsd	Soft-typing

CategoricalTimeseriesCoverage timeseries-domain-range.xsd [Informative]	None	No new coverage types are defined.
CategoricalTimeseriesDomainRange		
timeseries-domain-range.xsd	TimeseriesDomainRange	
[Informative]	timeseriesDR.xsd	Soft-typing
MeasurementTimeseriesMetadataExtension		
timeseries-domain-range.xsd	TimeseriesMetadataExtensio n	
[Informative]	timeseriesDR.xsd	Soft-typing
CategoricalTimeseriesMetadataExtension	T'	
timeseries-domain-range.xsd	TimeseriesMetadataExtensio n	
[Informative]	timeseriesDR.xsd	Soft-typing

# Annex D: Additions/Modifications to TimeseriesML 1.0 XML Schema

This annex contains additions/modifications to the TimeseriesML 1.0 XML Schema.

Updated	TimeseriesML XML	Notes
TimeseriesML XML	Schema	
Schema Type		
TimePeriodList (Version 1.2)	timeseriesDR.xsd	Previously, the TimeseriesML Domain-Range schema only allowed for a list of instantaneous time positions to be encoded under the gml:domainSet element (TimePositionList).  An amendment to the timeseriesDR.xsd allows the encoding of a list of Time Periods, which contain both a beginning dateTime and an ending dateTime. This has been added primarily to denote an observation's valid time that spans a range in time. For example, a maximum temperature that is valid from 12Z to 00Z needs a valid time that is denoted by both a beginning and ending time. Version 1.2 contains this update.

timeseriesMetadata (Version	timeseriesDR.xsd	In order to accommodate
1.2)		metadata applicable to an
<b>'</b>	timeseriesMetadata.xsd	irregularly spaced whole
		timeseries for Domain- Range
		encoding, an amendment to
		increase the cardinality of
		timeseriesMetadata from "1" to
		"unbounded" has been added to
		timeseriesDR.xsd.
		The amendment allows for
		dividing the entire irregularly
		spaced timeseries with different
		time spacings into segments that
		do contain regularly spaced time
		steps. Metadata can then be used
		to describe each of these
		individual segments. The
		amendment also necessitates an
		update to the documentation of
		both timeseriesMetadata in
		timeseriesDR.xsd and its child
		element TimeseriesMetadata in
		timeseriesMetadata.xsd to
		denote that metadata can be
		applied to the whole timeseries
		or individual regularly spaced
		segments of the whole
		irregularly spaced timeseries.
		Version 1.2 contains this update.

numberTimeSteps (Version 1.3)	timeseriesMetadata.xsd	This amendment allows for a specific 'count' of the number of time steps in a timeseries, or each homogenous (regularly spaced) segment of an irregularly spaced whole timeseries.  It is an optional TimeseriesMetadata property of type Integer for both the TVP and Domain-Range encodings.  TimeseriesMetadata is of type "tsml:TimeseriesMetadata Type". The additional property will be added to this type. Version 1.3 contains this update.
		added to this type. Version 1.3